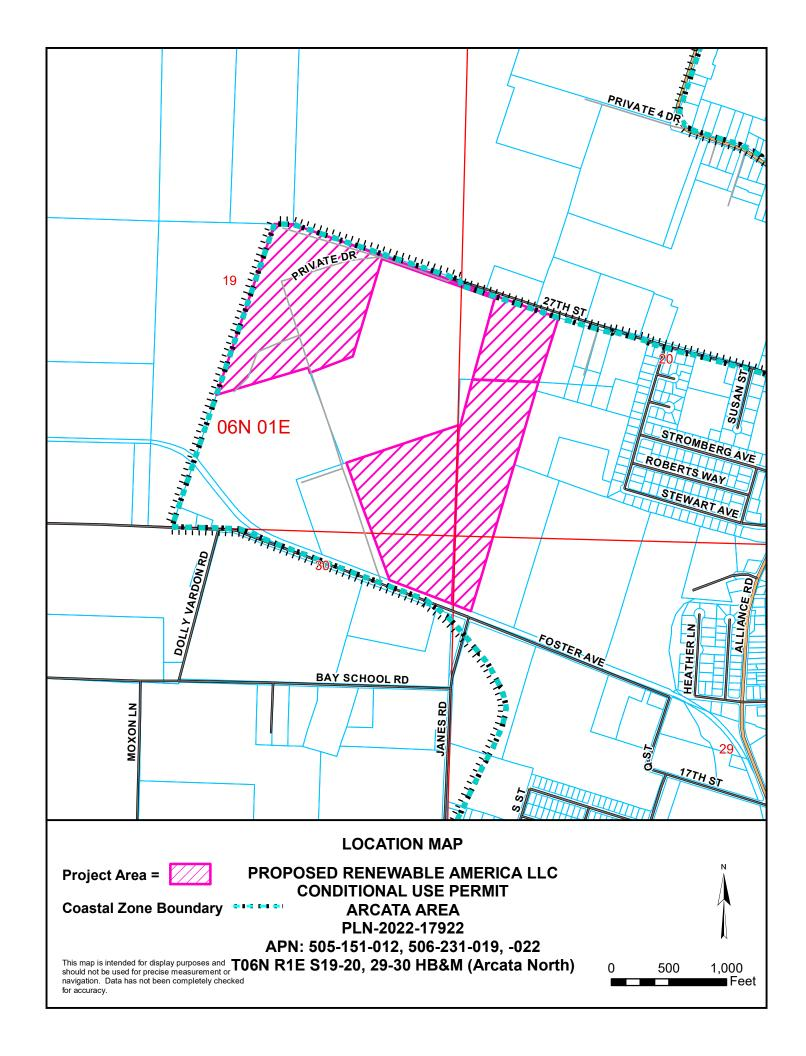
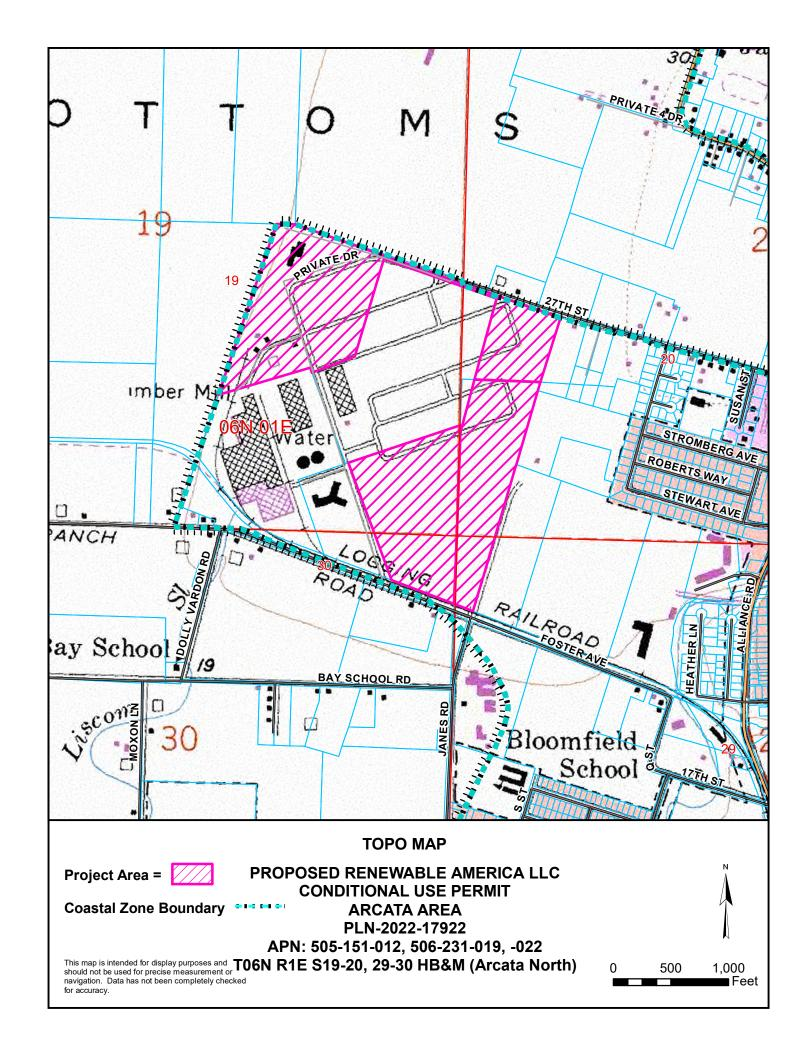
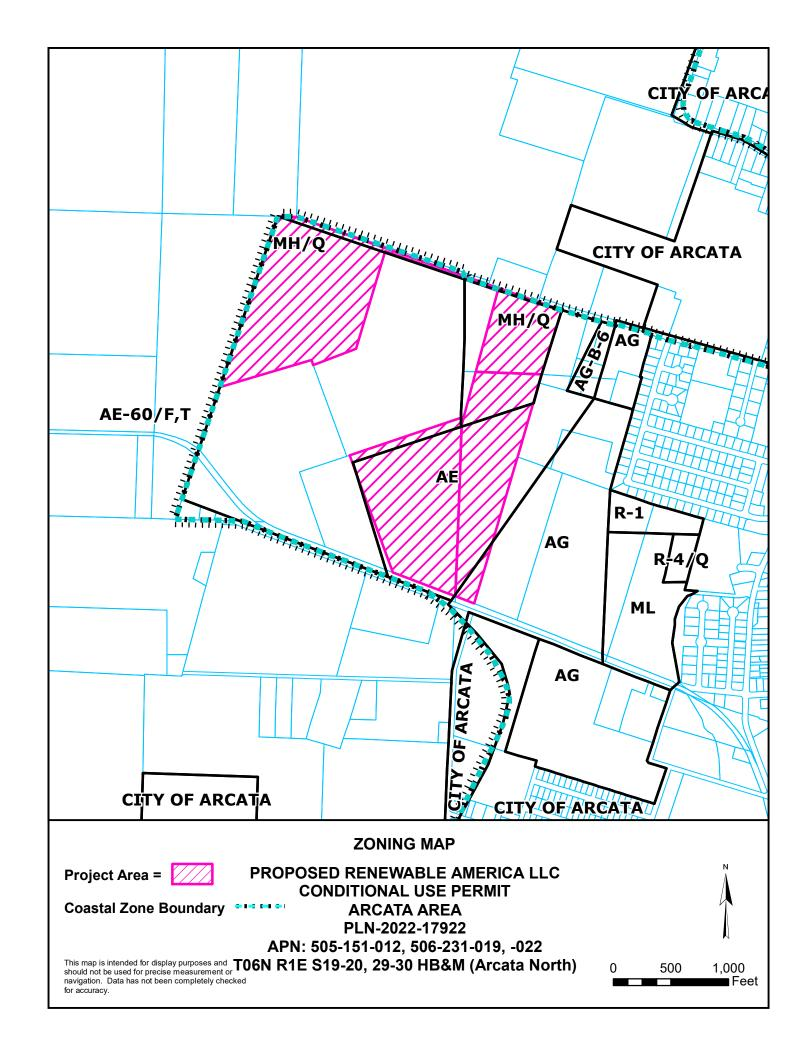
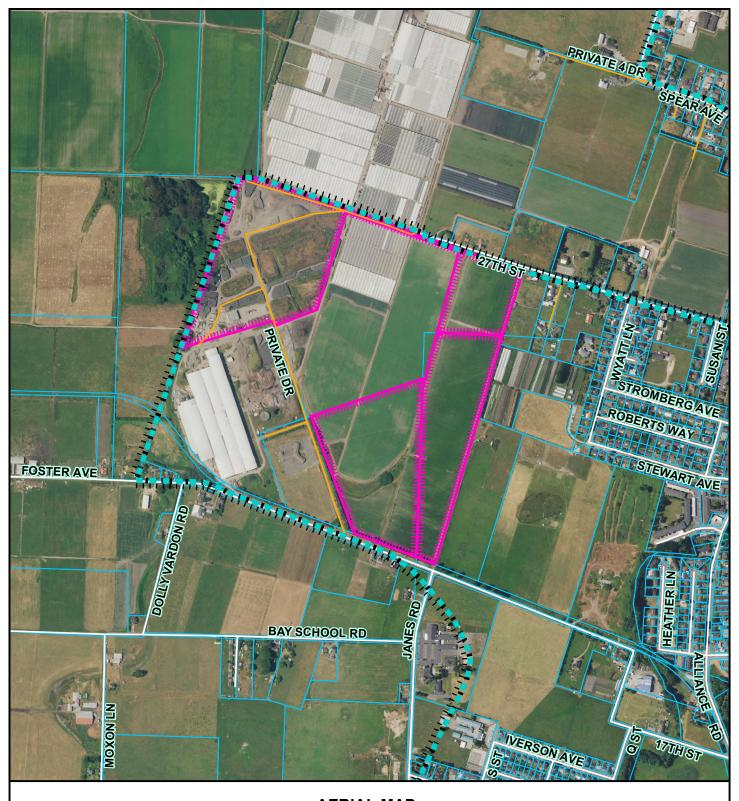
ATTACHMENT 2

Location Maps









AERIAL MAP

Project Area =

PROPOSED RENEWABLE AMERICA LLC **CONDITIONAL USE PERMIT**

Coastal Zone Boundary *

for accuracy.

ARCATA AREA PLN-2022-17922

APN: 505-151-012, 506-231-019, -022

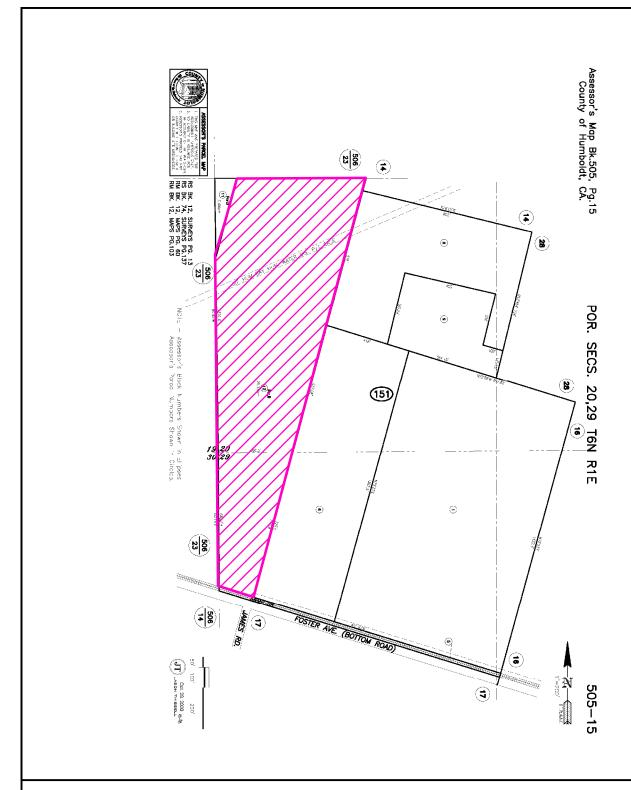
This map is intended for display purposes and should not be used for precise measurement or T06N R1E S19-20, 29-30 HB&M (Arcata North) navigation. Data has not been completely checked



1,000

■ Feet

500



ASSESSOR PARCEL MAP

PROPOSED RENEWABLE AMERICA LLC **CONDITIONAL USE PERMIT ARCATA AREA** PLN-2022-17922

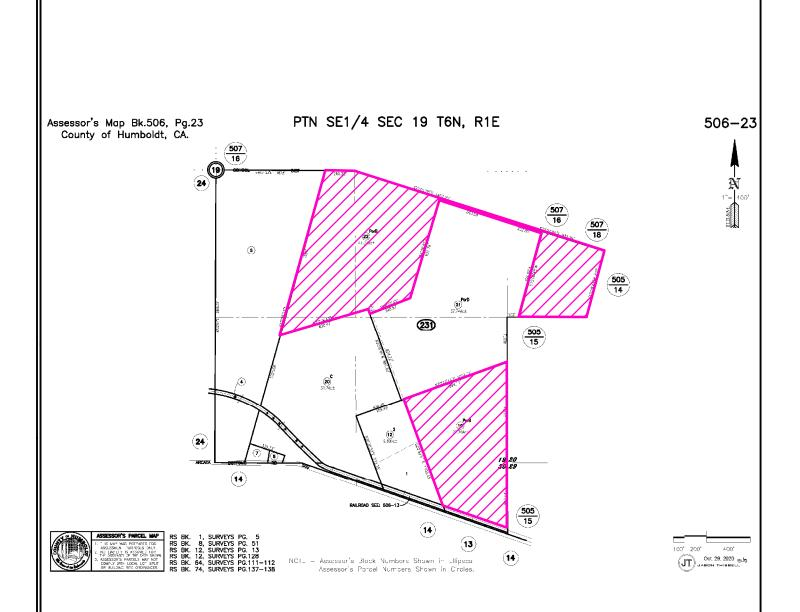
APN: 505-151-012, 506-231-019, -022

This map is intended for display purposes and should not be used for precise measurement or T06N R1E S19-20, 29-30 HB&M (Arcata North)

MAP NOT TO SCALE

navigation. Data has not been completely checked for accuracy.

Project Area =



ASSESSOR PARCEL MAP

Project Area =

for accuracy.

PROPOSED RENEWABLE AMERICA LLC CONDITIONAL USE PERMIT ARCATA AREA PLN-2022-17922

APN: 505-151-012, 506-231-019, -022

This map is intended for display purposes and should not be used for precise measurement or navigation. Data has not been completely checked



MAP NOT TO SCALE