SISKIYOU RESERVATION FIELDBROOK RD \bigcirc MENDOCINO COUNTY

LOCATION MAP

BAR IS ONE INCH ON ORIGINAL DRAWING	M
OKIGII VIE DIOTII ING	F
	ď
IF NOT ONE INCH ON THIS SHEET, ADJUST	0

D NAME: HUMBOLDT HILL RD, RIDGEWOOD DRV, NEW NAVY BASE RD, EEL RIVER DRV, AY RD, FIELDBROOK RD, THOMAS RD & SALMON CREEK RD, REDWOOD DRV	DESIGN SECTION ENGINEERING	COUNTY OF HUMBOLDT DEPARTMENT OF PUBLIC WORKS	
JECT NO.: MEASURE Z	DESIGNED BY: ENGR	2024 MEASURE Z	
TRACT NO.: 298100	DRAWN BY: ENGR	COVED CHEET INDEX AND	
WING FILE NAME: 2024 MEASURE Z	REVIEWED BY: JAB	COVER SHEET, INDEX AND	
T DATE: 02/16/2024	APPROVED BY: TRS	LOCATION MAP	

COUNTY OF HUMBOLDT DEPARTMENT PUBLIC WORKS

PROJECT PLANS FOR CONSTRUCTION OF MEASURE Z - 2024 HUMBOLDT HILL RD, RIDGEWOOD DRV, NEW NAVY BASE RD, EEL RIVER DRV, FIELDBROOK RD, MURRAY RD, SALMON CREEK RD, THOMAS RD, REDWOOD DRV CONTRACT NO. 298100



INDEX OF SHEETS

- COVER SHEET, SHEET INDEX, AND MAPS
- CONSTRUCTION AREA SIGNS & QUANTITIES
- TYPICAL SECTION AND DETAILS
- HUMBOLDT HILL ROAD
- RIDGEWOOD DRIVE
- NEW NAVY BASE ROAD
- EEL RIVER DRIVE MURRAY ROAD
- FIELDBROOK ROAD
- THOMAS ROAD & SALMON CREEK ROAD
- REDWOOD DRIVE GARBERVILLE

NOTES

THE CONTRACTOR SHALL HAVE A CLASS "A" LICENSE FOR THIS PROJECT.

PROJECT PLANS AND SPECIAL PROVISIONS TO BE SUPPLEMENT BY STATE OF CALIFORNIA DEPARTMENT OF TRANSPORTATION 2023 STANDARD PLANS AND STANDARD SPECIFICATIONS

(SEE APPLICABLE STANDARD PLAN LIST IN SPECIAL PROVISIONS)

FUNDING SOURCE

THIS PROJECT IS FUNDED BY HUMBOLDT COUNTY

RECOMMENDED

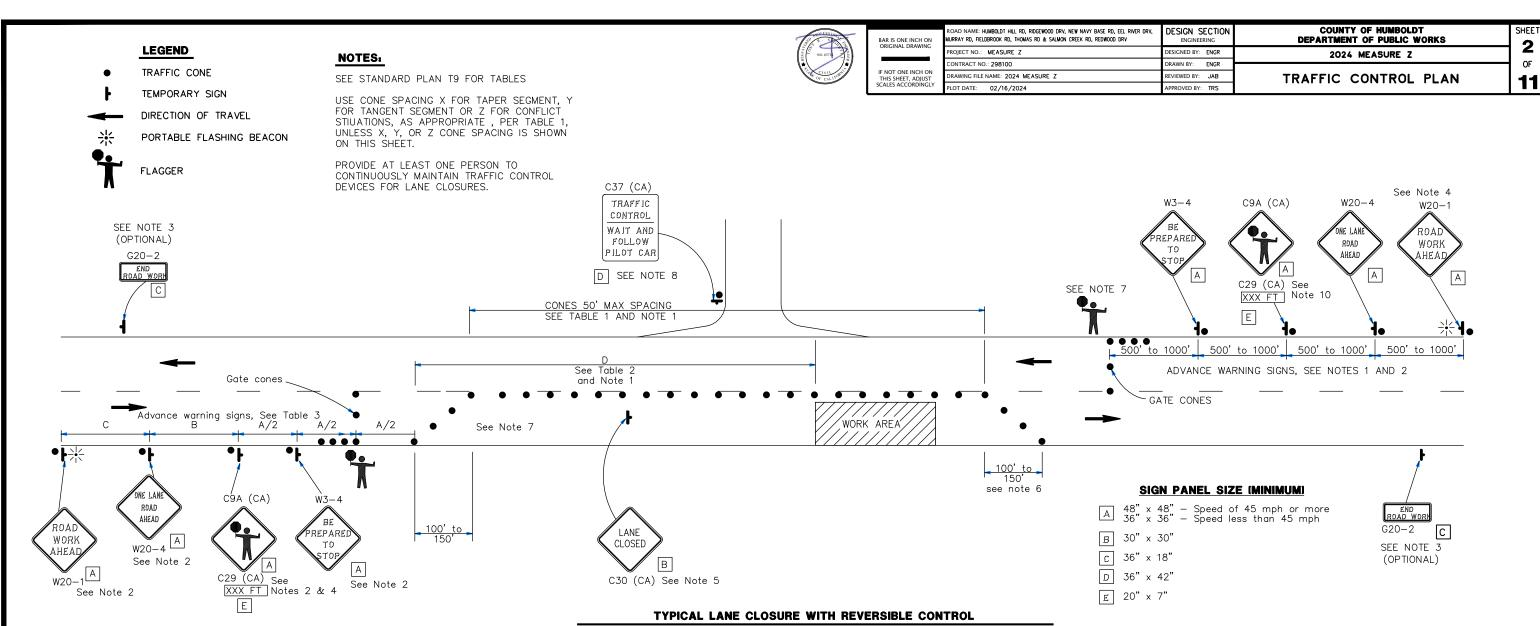
JEFFREY A. BALL RCE 7(631, EXP. 6/30/2025

2-16-2024

APPROVED

TONY R. SEGHETTI RCE 63714, EXP. 9/30/2024





NOTES:

- Portable delineators, placed at one—half the spacing indicated for traffic cones, may be used instead of cones for daytime closures only.
- Each advance warning sign in each direction of travel shall be equipped with at least two flags for daytime closure. Each flag shall be at least 16" x 16" in size and shall be orange or fluorescent red—orange in color. Flashing beacons shall be placed at the locations indicated for lane closure during hours of darkness.
- 3. A G20-2 "END ROAD WORK" sign, shall be placed at the end of the lane closure unless the end of work area is obvious, or ends within a larger project's limits.
- 4. An optional C29 (CA) sign may be placed below the C9A (CA) sign.
- 5. Place C30 (CA) "LANE CLOSED" sign at 500' to 1000' intervals Throughout extended work areas. They are optional if the work area is visible from the flagger station.
- 6. Length may be reduced by the Engineer to address site conditions.
- 7. Traffic cones or barricades may be placed on the optional taper as shown, barricades shall be Type I, II, OR III.
- 8. When a pilot car is used, place a C37 (CA) "TRAFFIC CONTROL—WAIT AND FOLLOW PILOT CAR" sign with a black legend on white background at all intersections, driveways and alleys without a flagger within the traffic control area.

OAD NAME: HUMBOLDT HILL RD, RIDGEWOOD DRV, NEW NAVY BASE RD, EEL RIVER DRV, JRRAY RD, FIELDBROOK RD, THOMAS RD & SALMON CREEK RD, REDWOOD DRV DESIGN SECTION ROJECT NO.: MEASURE Z ESIGNED BY: ENGR ONTRACT NO.: 298100 DRAWN BY: ENGR REVIEWED BY: JAB RAWING FILE NAME: 2024 MEASURE Z OT DATE: 02/16/2024

2024 MEASURE Z

COUNTY OF HUMBOLDT DEPARTMENT OF PUBLIC WORKS

SHEET 3

11

TYPICAL SECTION & DETAILS

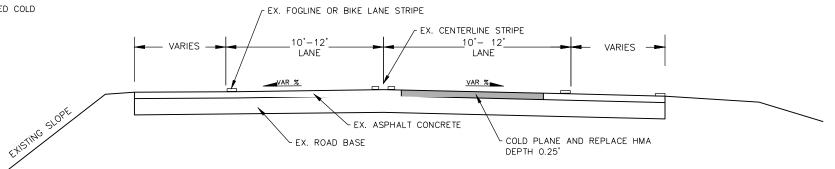
2) IF STOCKPILE AREA IS IN A TURNOUT, THE TURNOUT SHALL BE

1) MANAGE MATERIAL PER SECTION 13-4.03C OF CALTRANS STANDARD SPECIFICATIONS.

REESTABLISHED TO PRE-CONSTRUCTION CONDITIONS.


3) STRIPING AND MARKINGS BY COUNTY

4) SEE PLANS VIEW AND SUMMARY TABLE FOR PROPOSED COLD



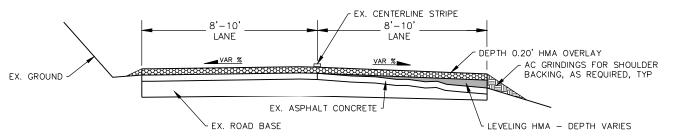
TYPICAL ROADWAY SECTION COLD PLANE & REPLACE HMA

NOT TO SCALE



TYPICAL COLD PLANE (GRIND) & REPLACE

COLD PLANE LIMITS AS PAINTED ON THE ROADWAY



TYPICAL ROADWAY SECTION HMA LEVELING & OVERLAY

NOT TO SCALE

COLD PLANE & HMA SITE TOTALS

SITE TOTALS			
	Cold Plane (SY)	HMA (tons)	
Humboldt Hill Rd	2467	416	
Ridgewood Dr	3867	653	
New Navy Base Rd	4667	788	
Eel River Drive	1760	297	
Murray Rd	3200	540	
Fieldbrook Rd	3067	518	
Redwood Dr - Garberville	1333	225	
Salmon Crk & Thomas Rd	0	428	
Total =	20361	3865	

SITE LOCATIONS

BEG/END SITE #	LAT*	LONG*	PM**	
	HUMBOLI	OT HILL		
P1	40.730000	-124.202100	0.96	
P2	40.726608	-124.202662	1.18	
	RIDGEWO	OOD DR		
P3	40.7344	-124.1632	0.70	
P4	40.7372	-124.1749	1.63	
	EEL RIVE	R DR		
P1	40.620056	-124.210176	0.02	
NEW NAVY BASE				
P1	40.825833	-124.176588	0.03	
P2	40.821659	-124.188097	0.66	
	MURRA	Y RD		
P1	40.970368	-124.049136	4.69	
P2	40.970395	-124.060044	4.09	
	FIELDBRO	OK RD		
P1	40.931393	-124.018738	2.28	
P2	40.933161	-124.019812	2.42	
Р3	40.939455	-124.02308	2.90	
P4	40.942465	-124.025961	3.17	
THOMAS RD				
P3	40.214700	-123.881600	2.29	
P4	40.218210	-123.879400	1.98	
SALMON CREEK				
P1	40.228500	-123.852950	2.15	
P2	40.228600	-123.850650	2.29	
REDWOOD DR				
P1	40.099388	-123.795022	0.21	
P2	40.101459	-123.794895	0.34	

^{*}LAT, LONG - Latitude and Longitude are shown in decimal degress

^{**}PM - Post Miles are approximate. PM's estimated from LAT/LONG calculator.





OAD NAME: HUMBOLDT HILL RD, RIDGEWOOD DRY, NEW NAVY BASE RD, EEL RIVER DRY, JRRAY RD, FIELDBROOK RD, THOMAS RD & SALMON CREEK RD, REDWOOD DRY DESIGN SECTION ROJECT NO.: MEASURE Z DESIGNED BY: ENGR ONTRACT NO.: 298100 DRAWN BY: ENGR REVIEWED BY: JAB
APPROVED BY: TRS PRAWING FILE NAME: 2024 MEASURE Z LOT DATE: 02/16/2024

2024 MEASURE Z HUMBOLDT HILL ROAD

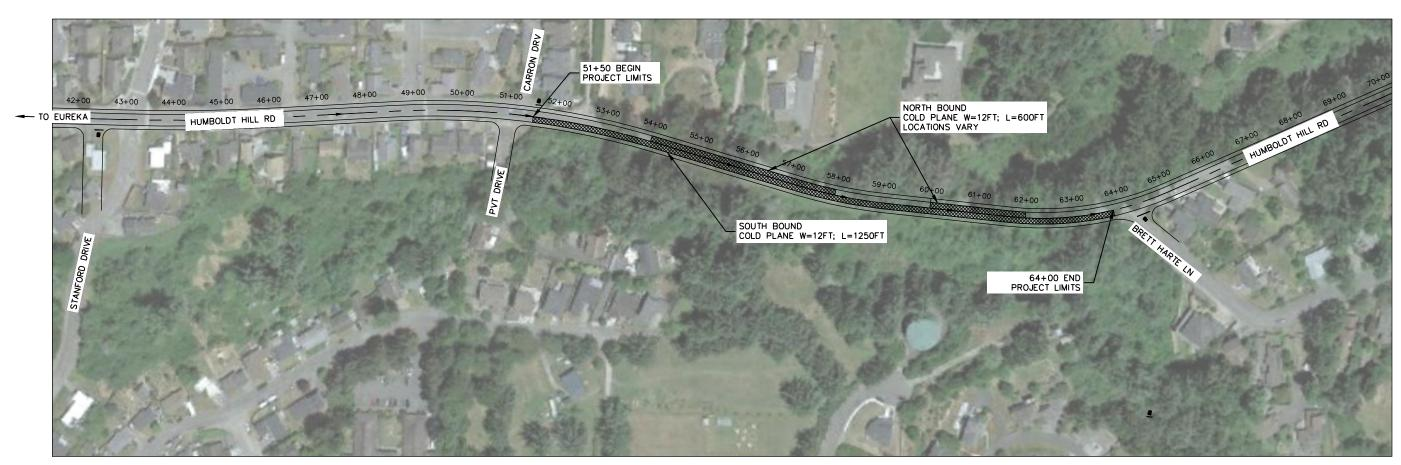
COUNTY OF HUMBOLDT DEPARTMENT OF PUBLIC WORKS

11

SHEET

4

SCALEI: 1"=100FT



NOTES:
1. STATIONING PER 29RS139
2. NORTH BOUND COLD PLANE
LOCATIONS TO BE MARKED BY
FIELD ENGINEER



OT DATE: 02/16/2024

5

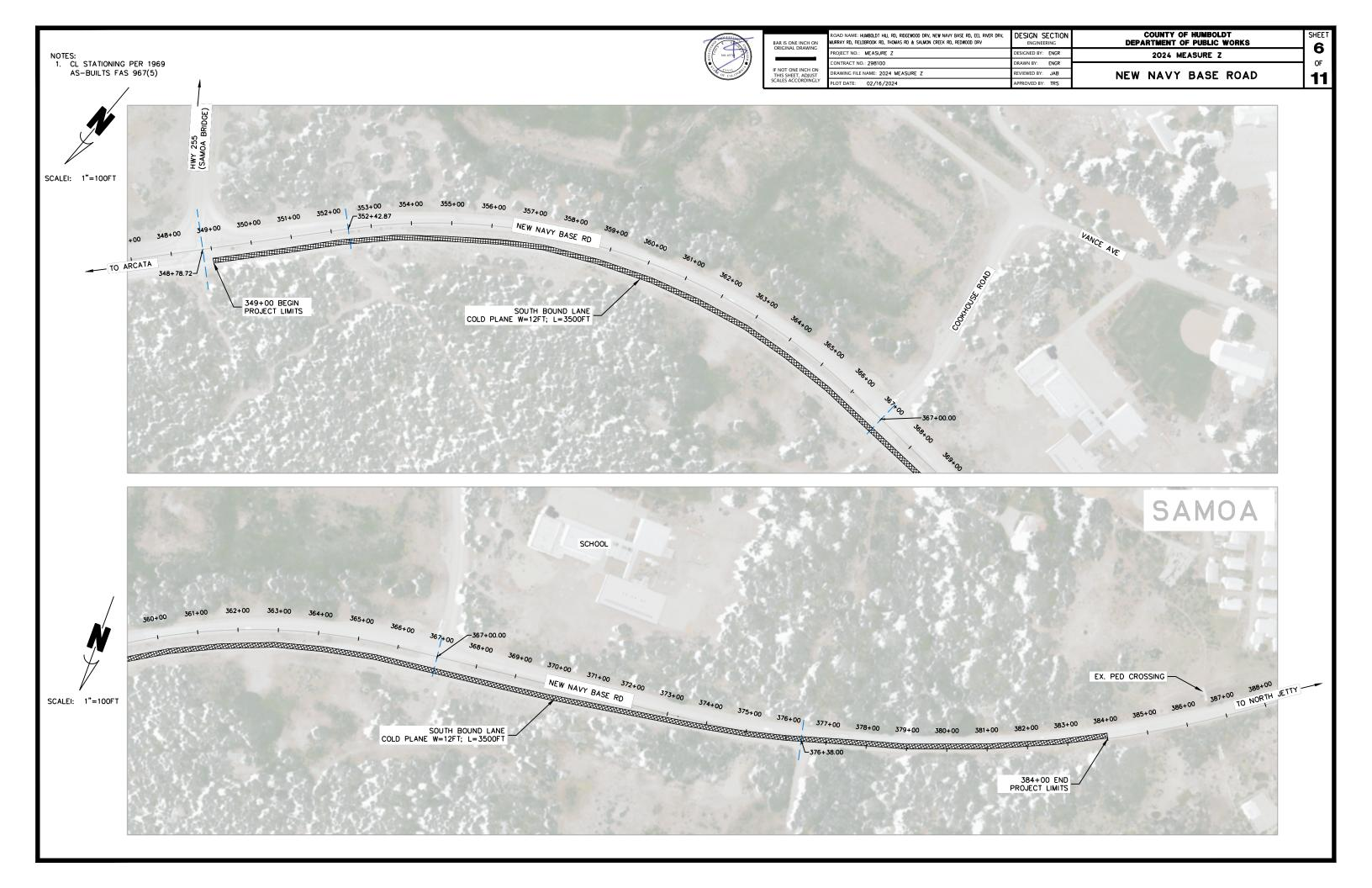
11

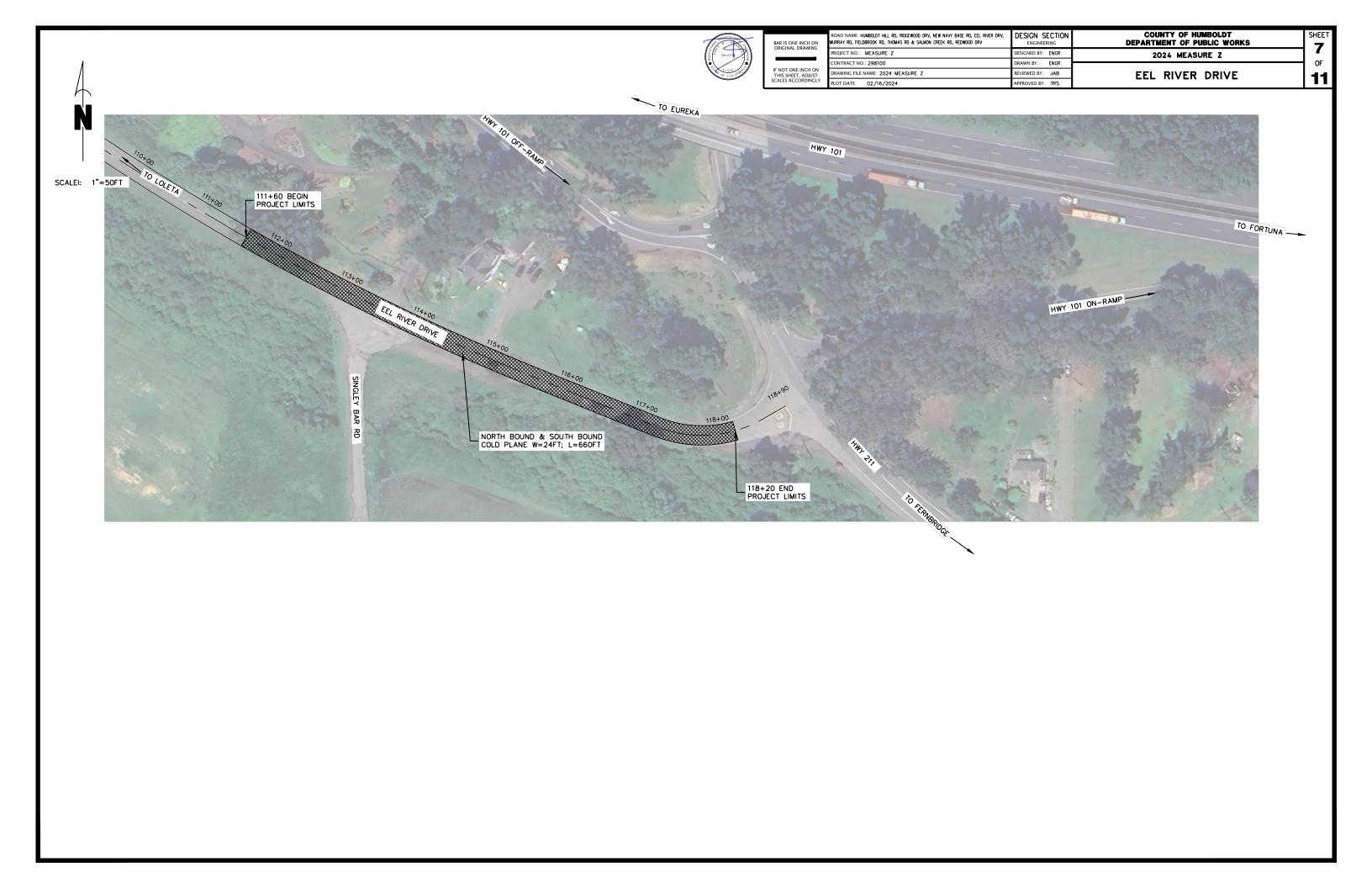




SCALE: 1"=100FT







NOTES: 1. CL STATIONING BASED ON 1971 ASBUILTS FOR MURRAY ROAD

BAR IS ONE INCH ON ORIGINAL DRAWING

ROAD NAME: HUMBOLDT HILL RD, RIDGEWOOD DRV, NEW NAVY BASE RD, EEL RIVER DRV, MURRAY RD, FIELDBROOK RD, THOMAS RD & SALMON CREEK RD, REDWOOD DRV DESIGN SECTION ENGINEERING PROJECT NO.: MEASURE Z DESIGNED BY: ENGR CONTRACT NO.: 298100 DRAWN BY: ENGR REVIEWED BY: JAB DRAWING FILE NAME: 2024 MEASURE Z PLOT DATE: 02/16/2024 APPROVED BY: TRS

2024 MEASURE Z MURRAY ROAD

COUNTY OF HUMBOLDT DEPARTMENT OF PUBLIC WORKS

11

8

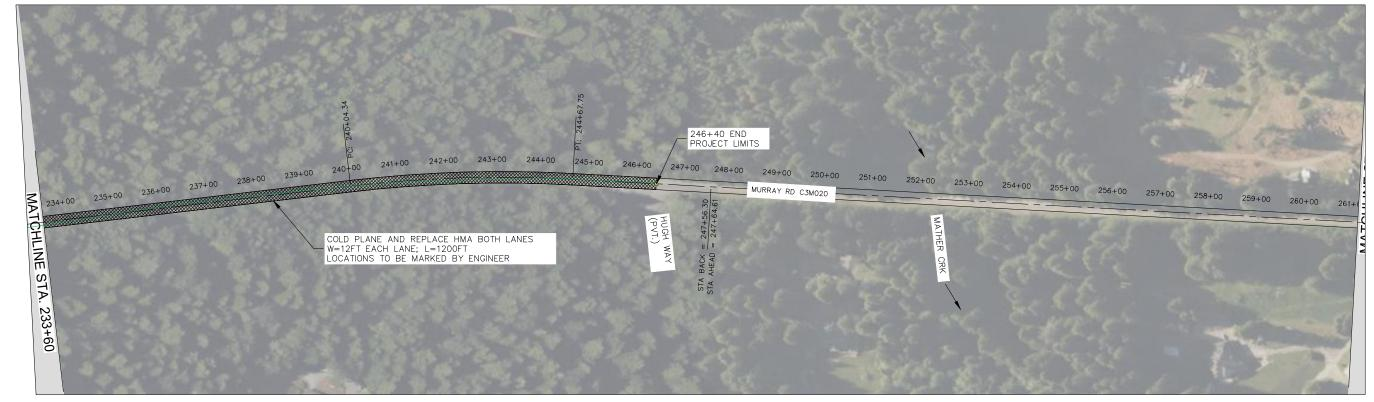
OF

207+00 208+00 209+00 TCHLINE STA. 206+15 COLD PLANE AND REPLACE HMA BOTH LANES W=12FT EACH LANE; L=1200FT LOCATIONS TO BE MARKED BY ENGINEER 214+20 BEGIN PROJECT LIMITS 219+00 220+00 221+00



PLAN VIEW

SCALE: 1"=100"








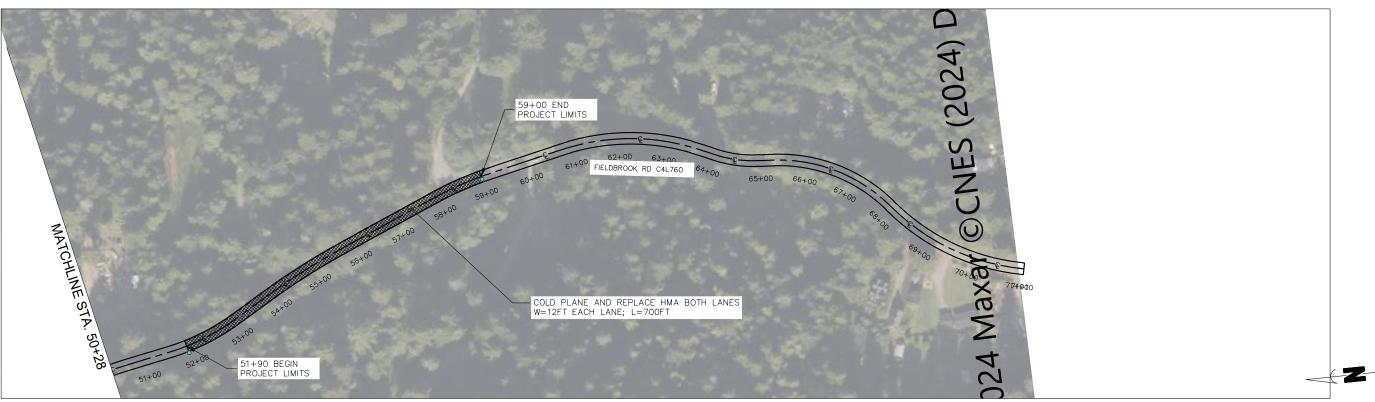


ROAD NAME: HUMBOLDT HILL RD, RIDGEWOOD DRV, NEW NAVY BASE RD, EEL RIV MURRAY RD, FIELDBROOK RD, THOMAS RD & SALMON CREEK RD, REDWOOD DRV	DESIGN SECTION ENGINEERING	COUNTY OF HUMBOLDT DEPARTMENT OF PUBLIC WORKS	
PROJECT NO.: MEASURE Z	DESIGNED BY: ENGR	2024 MEASURE Z	9
CONTRACT NO.: 298100	DRAWN BY: ENGR		OF
DRAWING FILE NAME: 2024 MEASURE Z	REVIEWED BY: JAB	FIELDBROOK ROAD	44
PLOT DATE: 02/16/2024 REVISION DATE:	APPROVED BY: TRS		

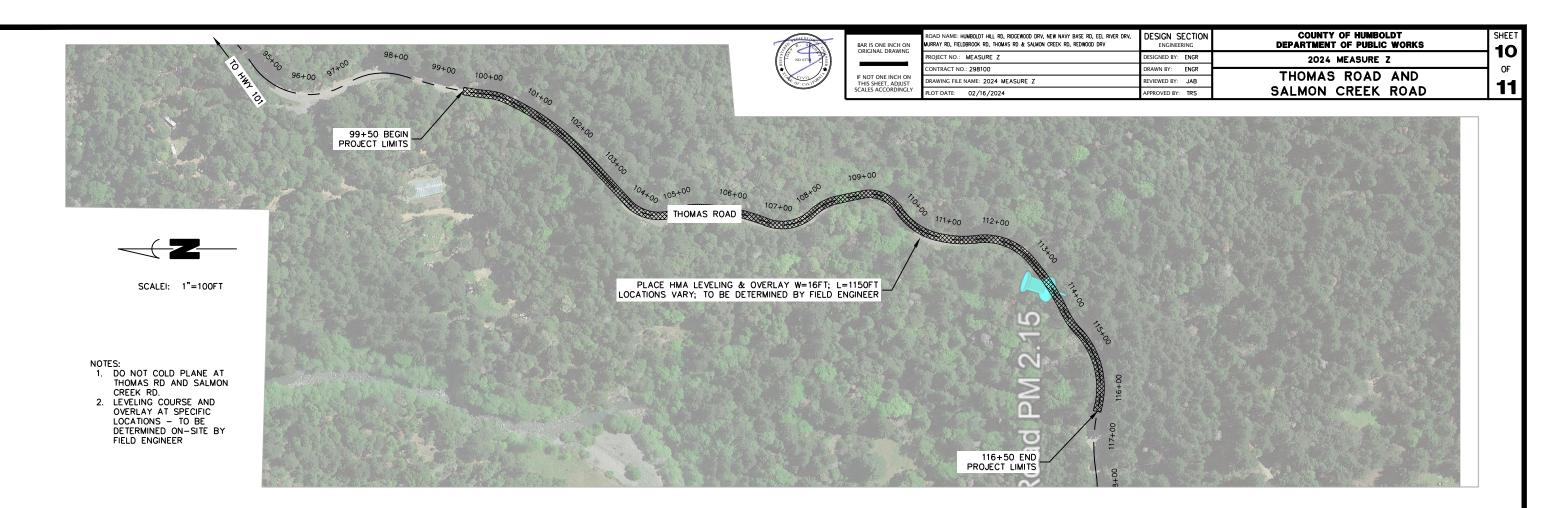


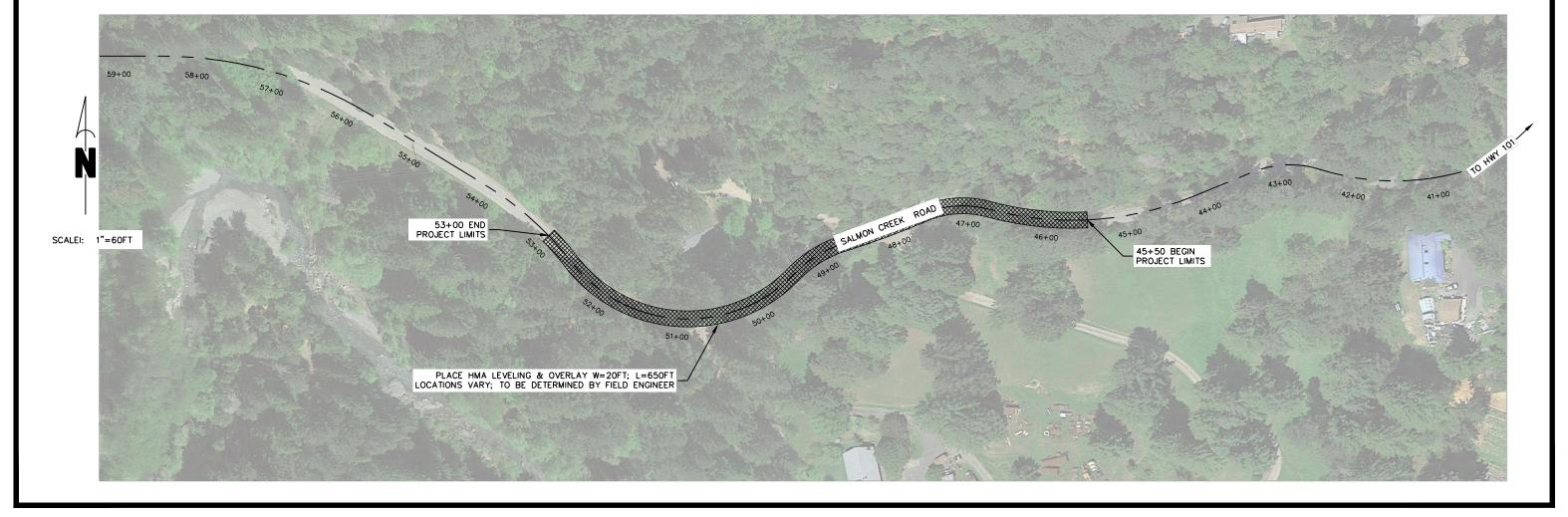
PLAN VIEW

SCALE: 1"=100'



PLAN VIEW







ROAD NAME: HUMBOLDT HILL RD, RIDGEWOOD DRY, NEW NAVY BASE RD, EEL RIVER DRY, MURRAY RD, FIELDBROOK RD, THOMAS RD & SALMON CREEK RD, REDWOOD DRY DESIGN SECTION ENGINEERING DESIGNED BY: ENGR
DRAWN BY: ENGR PROJECT NO.: MEASURE Z CONTRACT NO.: 298100 REVIEWED BY: JAB
APPROVED BY: TRS DRAWING FILE NAME: 2024 MEASURE Z

2024 MEASURE Z

COUNTY OF HUMBOLDT DEPARTMENT OF PUBLIC WORKS

SHEET

OF

11

REDWOOD DRIVE

TO REDWAY TO REDWAY SILY MARKAD OOOOOO OOOOOO OOOOOO OOOOOO OOOOOO	493+50 END PROJECT LIMITS REDWOOD DR	CHURCH ST	486+00 BEGIN PROJECT LIMITS	MAPLE LN
#WY 101 OFF-RAMP	49.5+00	0+00 489+00 488+00 487+0	0 486+00 485+00 484+00	483+00 482+00 481+00 480+00

SCALEI: 1"=60FT

NOTES:
1. STATIONING PER BOOK 2 HW PGS 27-28
2. COLD PLANE 8 FT WIDE CENTERED ON EX.
AC SEAM