

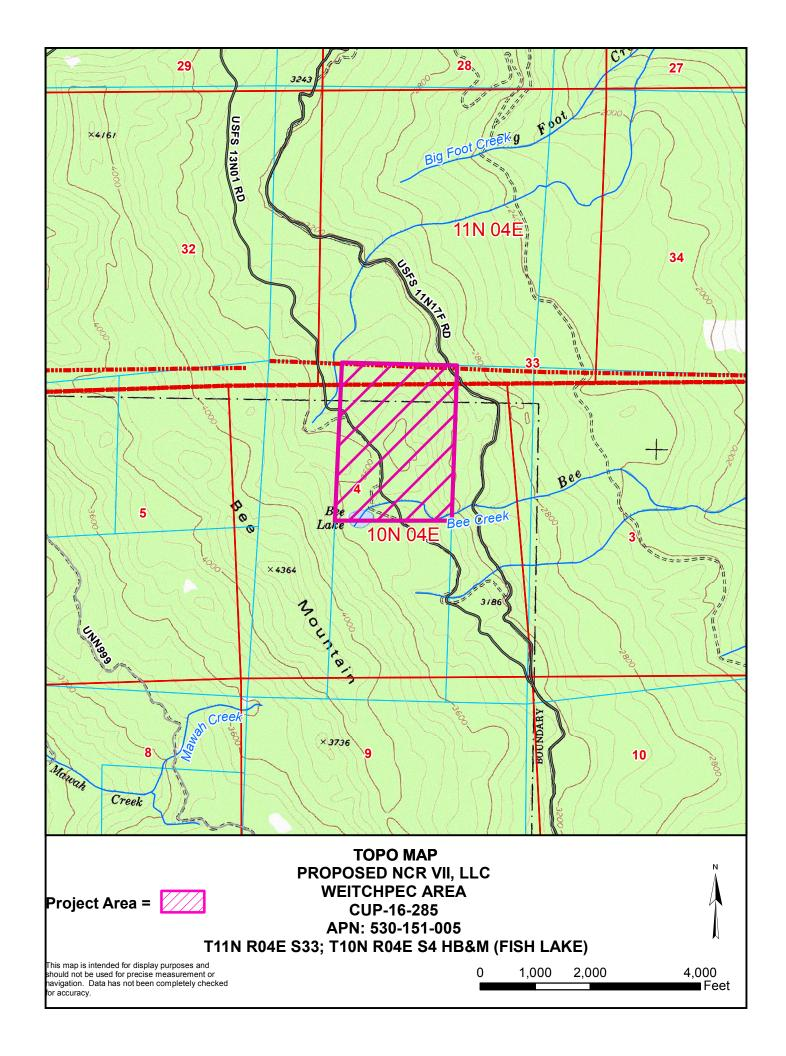
Project Area =

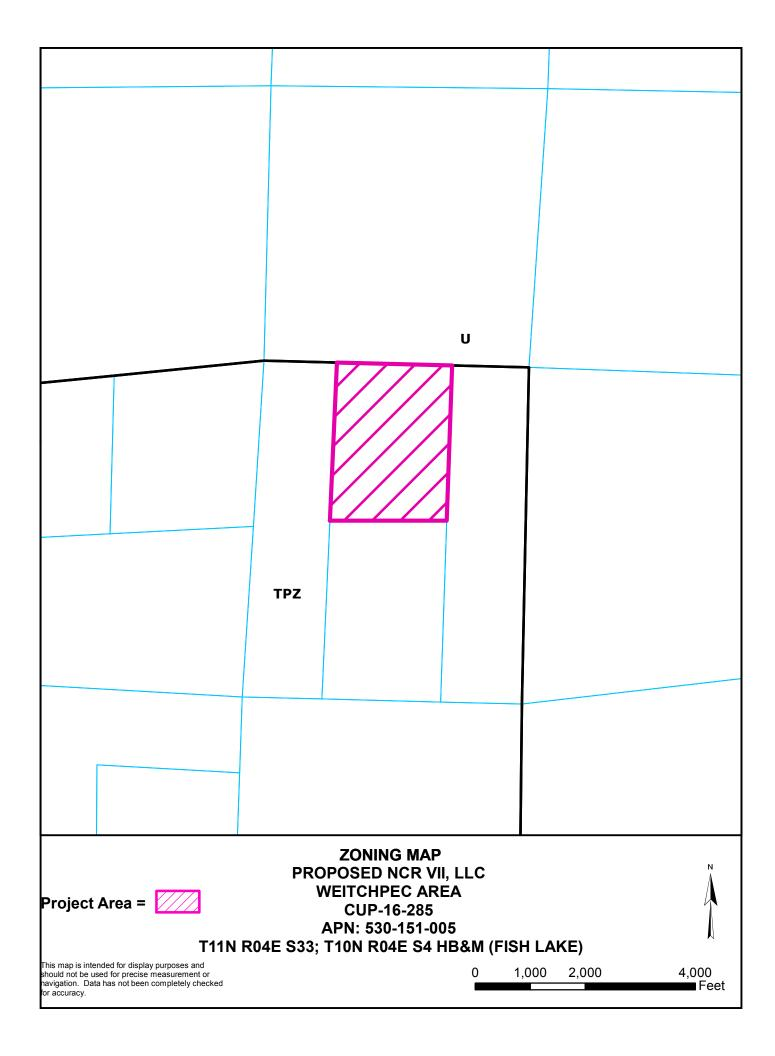
AERIAL MAP PROPOSED NCR VII, LLC WEITCHPEC AREA CUP-16-285 APN: 530-151-005

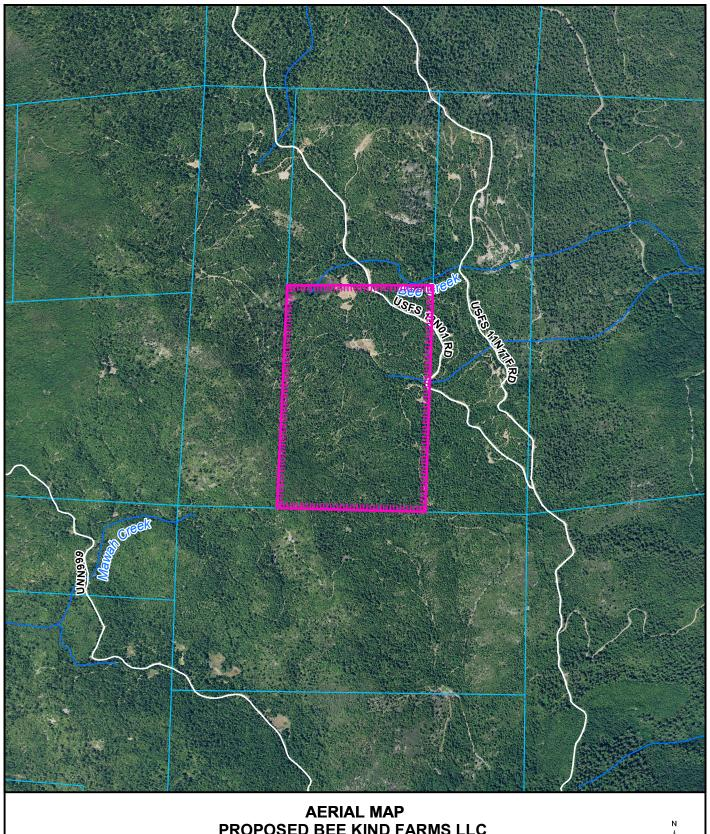
T11N R04E S33; T10N R04E S4 HB&M (FISH LAKE)

This map is intended for display purposes and should not be used for precise measurement or navigation. Data has not been completely checked for accuracy.









Project Area =

PROPOSED BEE KIND FARMS LLC **WEITCHPEC AREA** CUP-16-706 APN: 530-151-004-000

T10N R04E S4; S9 HB&M (FISH LAKE)

This map is intended for display purposes and should not be used for precise measurement or navigation. Data has not been completely checked for accuracy.



