### LESS THAN 3 ACRE CONVERSION EXEMPTION

STATE OF CALIFORNIA DEPARTMENT OF FORESTRY AND FIRE PROTECTION NOTICE OF TIMBER OPERATIONS THAT ARE EXEMPT FROM CONVERSION AND TIMBER HARVESTING PLAN REQUIREMENTS RM-73 (1104.1a) (11/12)

VALID FOR ONE YEAR FROM DATE OF RECEIPT BY CAL FIRE TIMBER OPERATIONS CANNOT START UNTIL VALID COPY OF A NOTICE OF ACCEPTANCE IS RECEIVED FROM CAL FIRE

FOR A	ADMIN. USE ONLY VO. Soon
Date of Receipt_	APR 0 3 2015
Date Accepted	4.06.2015
Date Expires	4.05.2016

The Director of the Department of Forestry and Fire Protection (CAL FIRE) is hereby notified of timber operations under the requirements of 14 CCR § 1104.1(a): Harvesting of trees that is a single conversion to a non-timber growing use of timberland of less than three acres. (See 14 CCR § 1104.1(a) for a description of the conditions on the conduct of this type of timber operation and additional information that is required to be submitted.) Complete Items 1 through 8 on both pages of this notice.

TIMBER OWNER/EL OF BEGOED, F

	1,5	1 4441	IDEI/ OAMAEL	(S) OF RECORD: [	<u>Jejan Petrushevsk</u>	<u>I</u>			
	Ad	Address: <u>P.O. Box 2114</u>							
		/: <u>Rec</u>	•	State <u>CA</u>	Zip <u>95560</u>		707-223-1601		
	A a	nd Bb	uarter, accordi elow. <b>For fi</b> m	ng to BOE Harvest	Value Schedules, I	Rule 1024. If yo	u believe your harv	the harvest is exempt (Revenue a d from an operation whose value of est may qualify for this exemption ns call the State Board of Equal amento, California 94279-0080; o	ides not exceed \$3,000
•	<b>3</b> 6	A.	Circle the opt	ion that most closel	y estimates the tota	al volume for thi	s harvest, in thousa	inds of board feet (mbf - Net Scrib	Samueli ent t
	3.		Under 8 m	bf 8-15	mbf 16	3-25 mbf	Over 25 mbf	and or poore test (tubl - Met 90ND)	ner snort log);
		В.	Estimate the	species composition	of the timber that	will be removed		(numbers should sum to 100%):	
			Redwood,	%; Ponderosa/s	Sugar pine	%; Douglas-fi	r <u>25</u> %; Fir	%:	
			Port-Orford C	edar%;	Cedar (IC, WRC)	%; O	ther conifer	%;. Other hardwood _75 %.	
•	2.	TIME	BERLAND OW	NER(S) OF RECOF	RD: <u>Dejan Petrus</u> ł	<u>ievski</u>			
	Add		P.O. Box 2114				,	•	
l cert	City tify, inve	Redu Inder It to ac	<u>way</u> penalty of pe priculture and	State: <u>CA</u> rjury, that this is a	Zip <u>95560.</u> 9ne-time convers	Phone; ion to a non-ti	707-223-1601 mberland use and	that there is a "bona fide intent	" I14 CCR & 1100/6\\
			RE	1///	1.11				
	3,			ROPERATOR(S)!	Namo Ioa Pian				17/15
	Addı		O. Box 374	1.01.2/11.01.10/1.1	valle <u>joe Nice</u>	LIO, INO.	A-641		
		Lolet		_State-GA	Zlp_95551	Phone	<u>707-499-7150</u>		
	SIGN	IATUR	E /	100/	Control Contro			Data 3 - 2	6-15
	4. Sectl	ciassii	nate the legal i ed. The map fication of all w Township	atercourses, and la	he location of timbers ership boundaries, nding locations. Se & Meridian	erland conversion the location of the		the location of the timberland con, boundaries of the conversion, loc	

Page 1 NOTE: This form has two pages. Continue on and complete page 2. Read the instructions before attempting to complete.

County

HUM

Base & Meridian

HB& M

30

48

3E

Acreage to be Converted Assessors' Parcel Number

222-083-07

2.5

APR 03 2015

LESS THAN THREE ACRE CONVERSION EXEMPTION Page 2 5. The following are limitations or requirements for timber operations conducted under a Less Than Three Acre Conversion Exemption (Notice, Notice of Conversion Exemption, Conversion Exemption): Timber operations shall comply with all other applicable provisions of the Forest Practice Act and regulations, county general plans, zoning ordinances, and any implementing ordinances; copies of the state rules and regulations may be found on CAL FIRE's Web Page on the All timber operations shall be complete within one year from the date of acceptance by CAL FIRE. All conversion activities shall be complete within two years from the date of acceptance by CAL FIRE unless under permit by local jurisdiction. Failure to complete the conversion requires compliance with stocking standards and stocking report requirements of the Forest Practice Act and Board of Forestry and Fire Protection regulations. The timber operator shall remove or dispose of all slash or woody debris in accordance with 14 CCR § 1104.1(a)(2)(D)(1)-(9). The timberland owner may assume responsibility for the slash treatment, provided the landowner acknowledges in writing to CAL FIRE such responsibility at the time of submission of this notice. The specific requirements shall be included with the acknowledgement. Timber operations may be conducted during the winter period. Tractor operations in the winter period are allowed under any of the conditions No timber operations are allowed within a watercourse and lake protection zone unless specifically approved by local permit (e.g., county, city). No timber operations shall be conducted until CAL FIRE's notice of acceptance is received and a valid copy of this notice and CAL FIRE's acceptance shall be kept on site during timber operations, No sites of rare, threatened or endangered plants or animals or species of special concern shall be disturbed, threatened, or damaged. No timber operations are allowed on significant historical or archeological sites. Within one month of the completion of timber operations, including slash disposal, the timberland owner shall submit a work completion report A violation of the conversion exemption, including a conversion applied for in the name of someone other than the person or entity implementing the conversion in bona fide good faith, are violations of the Forest Practice Act and penalties may accrue up to ten thousand dollars (\$10,000) for each violation pursuant to Article 8 (commencing with Section 4601). \_, declare as the authorized designee of the County Board of Supervisors that this conversion exemption is in conformance with all county regulatory requirements, including public notice. (If the county has authorized a designee this item SIGNATURE Registered Professional Forester preparing Notice: Name Chris Carroll Number <u>2628</u> Address 165 S. Fortuna Blvd. State CA Zip 95540 Phone 707-725-1897 I have, or my supervised designee has, (1) prepared this Notice of Conversion Exemption Timber Operations; (2) visited the site and flagged the boundaries of the conversion exemption, applicable WLPZs and equipment limitation zones; (3) prepared a Neighborhood Notice of Conversion Exemption according to 14 CCR § 1104.1(a)(3) to be mailed by the landowner to adjacent landowners; and (4) posted and dated a copy of the Neighborhood Notice of Conversion Exemption on the ownership, visible to the public, at least 5 days prior to the postmark date of submission of the Notice of Conversion Exemption. I certify that if the County Board of Supervisors has not designated a representative authorized to sign in Item 6 that I, or my supervised designer, confected the county and the Notice is inconformance with county regulations. SIGNATURE of RPF NOTICE SUBMITTER(S): Dejan Petrushevski Address: P.O. Box 2114 City: Redway State CA Phone 707-223-1601 Submitter must be 1, 2, or 3 above, and must sign, SIGNATURE FILE THIS NOTICE WITH THE CAL FIRE OFFICE BELOW FOR THE COUNTY IN WHICH THE OPERATION WILL OCCUR:

. //	/	THE OF ENAMED AND DESCRIPTION OF THE OFFICE OFFICE OFFICE OFFICE OFFICE OFFICE OFFICE OFFICE OFFICE
Santa Rosa, CA 95401  Alameda, Colusa, Contra Costa, Del Norte, Humboldt, Lake, Marln, Mendocino, Napa, San Mateo, Santa Clara, Santa Cruz, Solano,	Sierra, Siskiyou, Sutter, Tehama,	Forest Practice, CAL FIRE 1234 East Shaw Avenue Fresno, CA 93710 Alpine, Amador, Calaveras, El Dorado, Fresno, Imperial, Inyo, Kern, Los Angeles, Madera, Mariposa, Merced, Mono, Monterey, Orange, Riverside, San Benito, San Bemardino, San Diego, San Luis Obispo, Santa Barbara,
Sonoma, western Trinity and Yolo Counties	1 45 1 44	Stanislaus, Tuolumne, Tulare, and Ventura Counties

RECEIVED

APR 03 2015

#### **Project Description**

This Conversion Exemption proposes to convert timberland into agriculture and new road. Per the Humboldt County General Plan, the conversion exemption area is presently zoned Timber Production (TPZ). Humboldt County's Grading and Open Space Ordinance does not apply to this project because the conversion exemption area is zoned TPZ, and the property is greater than 3 acres in size. Consequently, Item 6 is not signed by the County's designee. The RPF has attached an e-mail from Humboldt County Planning, which states that no County review is required for Less Than 3-Acre Conversion Exemptions on TPZ lands.

#### Addendum 14CCR 1104.1(a)(1)(E)(1-4)

The timberland owner has certified via his signature, under penalty of perjury, that this is a one-time conversion to Agriculture and new road. The timberland owner understands that a "Bona Fide Intention or bona fide intent" is a present, sincere intention of the applicant to conform with and successfully execute the conversion plan, as determined by the Director in accordance with provisions of Sec. 1105.2 (Ref.: Sec. 4623, PRC).

#### Addendum 14CCR 1104.1(a)(2)(F)

The conversion area does not include any watercourses and is not located within a WLPZ or Class III ELZ.

#### Addendum 14CCR 1104.1(a)(6)

#### The extent of the vegetation removal and site preparation required for the conversion;

The conversion area consists of second growth tancak and Douglas-fir. The conversion area will require timber harvesting, site preparation, and treatment of logging slash and woody debris (see requirements proceeding page). Following timber harvesting, excavation and grading are expected to be needed to successfully convert the site to the stated uses.

#### The suitability of soils, slope, aspect, and microclimate for the stated non-timber use;

The conversion exemption area's slopes are gentle with an aspect favorable for agriculture. The soils are inadequate for agriculture but grow medium is imported and therefore not a limiting factor. The new road utilizes existing skid road segments, which helps minimize loss of timberland. The new road is located on the gentlest slopes available given the constraints of property boundaries and other physical limitations.

RECEIVED

APR 03 2015

#### Addendum 14CCR 1104.1(a)(2)(D) - Treatment of Logging Slash and Woody Debris.

- Unless otherwise required, slash greater than one inch in diameter and greater than two feet long, and woody debris, except pine, shall receive full treatment no later than April 1 of the year following its creation, or within one year from the date of acceptance of the conversion exemption by the Director, whichever comes first.
- 2. All pine slash three inches and greater in diameter and longer than four feet must receive initial treatment if it is still on the parcel, within 7 days of its creation.
- 3. All pine woody debris longer than four feet must receive an initial treatment prior to full treatment.
- 4. Initial treatment shall include limbing woody debris and cutting slash and woody debris into lengths of less than four feet, and leaving the pieces exposed to solar radiation to aid in rapid drying.
- 5. Full treatment of all pine slash and woody debris must be completed by March 1 of the year following its creation, or within one year from the date of acceptance of the conversion exemption by the Director, whichever comes first.
- 6. Full slash and woody debris treatment may include any of the following:
  - a. Burying;
  - b. Chipping and spreading;
  - c. Piling and burning; or
  - d. Removing slash and woody debris from the site for treatment in compliance with (a)-(b). Slash and woody debris may not be burned by open outdoor fires except under permit from the appropriate fire protection agency, if required, the local air pollution control district or air quality management district. The burning must occur on the property where the slash and woody debris originated.
- 7. Slash and woody debris, except for pine, which is cut up for firewood shall be cut to lengths 24 inches or less and set aside for drying by April 1 of the year following its creation. Pine slash and woody debris which is cut up for firewood shall be cut to lengths 24 inches or less and set aside for drying within seven days of its creation.
- 8. Any treatment which involves burning of slash or woody debris shall comply with all state and local fire and air quality rules.

RECEIVED

APR 03 2015

## WINTER OPERATING PLAN

- 1. The erosion hazard rating for the conversion exemption area is moderate.
- 2. Mechanical site preparation is proposed.
- 3. The yarding system for the conversion exemption is ground based.
- 4. This Winter Operating Plan is for all timber operations occurring from October 15 to May 1.
- No watercourses occur in the conversion exemption area. Class II and III Watercourses are located downstream however.
- 6. Use of logging roads, tractor roads, or landings shall not take place at any location where "Saturated Soil Conditions" exist, where a "Stable Operating Surface" does not exist, or when visibly turbid water from the road, landing, or skid trail surface or inside ditch may reach a watercourse or lake.
- 7. No unstable areas occur within or nearby the conversion exemption area.
- 8. Winter Operations Restrictions:
  - a. Logging roads, landings or tractor roads shall not be used when visibly turbid water from the road, landing or tractor road (skid trail) or an inside ditch associated with the logging road, landing or tractor road may reach a watercourse or lake in amounts sufficient to cause a turbidity increase in Class I, II, III or IV waters.
  - b. Log hauling on logging roads and landings shall be limited to those which are hydrologically disconnected from watercourses to the extent feasible, and exhibit a stable operating surface.
  - c. Concurrent with use for log hauling, approaches to logging road watercourse crossings shall be treated for erosion control as needed to minimize soil erosion and sediment transport and to prevent the discharge of sediment into watercourses and lakes in quantities deleterious to the beneficial uses of water.
  - d. Concurrent with use for log hauling, all traveled surfaces of logging roads in a WLPZ or within any ELZ or EEZ designated for watercourse or lake protection shall be treated for erosion control as needed to minimize soil erosion and sediment transport and to prevent the discharge of sediment into watercourses and lakes in quantities deleterious to the beneficial uses of water.
  - e. Grading to obtain a drier running surface more than one time before reincorporation of any resulting berms back into the road surface is prohibited.
  - f. Unless the winter period operating plan proposes operations during an extended wet weather period with low antecedent soil wetness, no tractor roads shall be constructed, reconstructed, or used on slopes that are over 40 percent and within 200 feet of a Class I, II, or III watercourse, as measured from the watercourse or lake transition line during the extended wet weather period.
  - g. Logging roads, landings and tractor roads shall not be used when sediment from the logging road, landing or tractor road surface is transported to a watercourse or a drainage facility that discharges into a watercourse in amounts sufficient to cause a visible increase in turbidity in Class I, II, III, or IV waters.
  - h. Logging roads and landings shall not be used for log hauling when saturated soil conditions result in the visible increase in turbidity specified in Class I, II, III, or IV waters.

RECEIVED


APR 03 2015

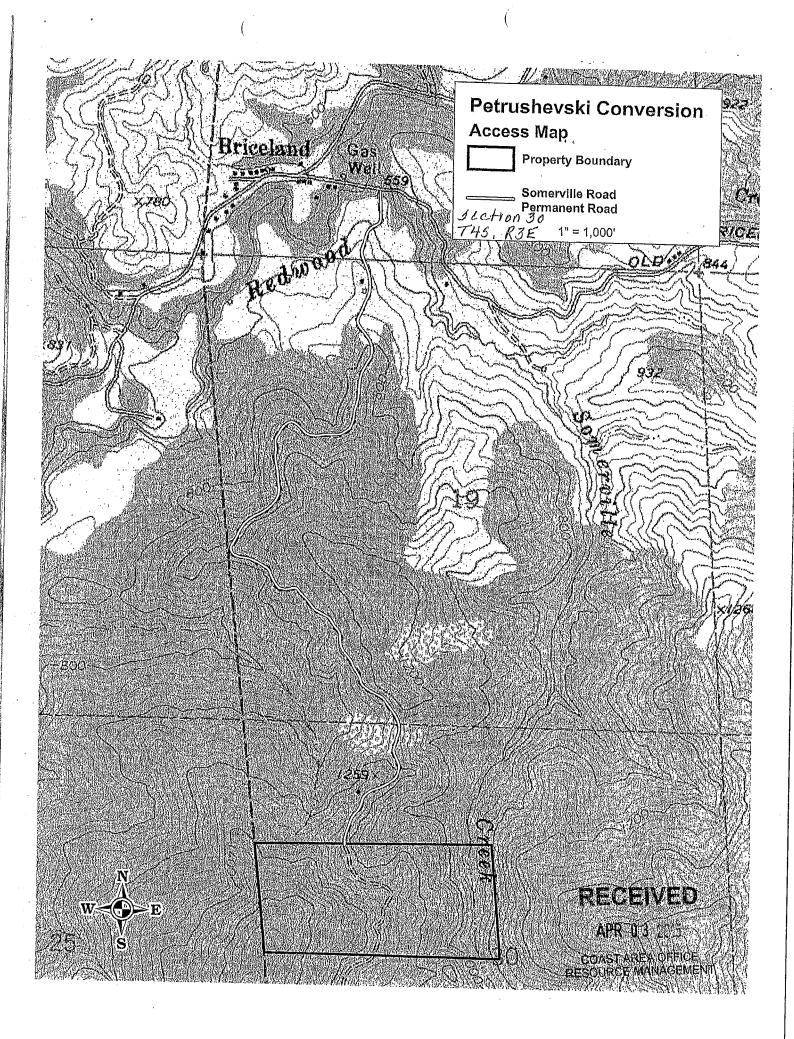
# WINTER OPERATING PLAN (CONT.)


- i. SATURATED SOIL CONDITIONS: means that soil and/or surface material pore spaces are filled with water to such an extent that runoff is likely to occur. Indicators of saturated soil conditions may include, but are not limited to: (1) areas of ponded water, (2) pumping of fines from the soil or road surfacing material during timber operations, (3) loss of bearing strength resulting in the deflection of soil or road surfaces under a load, such as the creation of wheel ruts, (4) spinning or churning of wheels or tracks that produces a wet slurry, or (5) inadequate traction without blading wet soil or surfacing materials.
- j. STABLE OPERATING SURFACE: means a road or landing surface that can support vehicular traffic and has a structurally sound road base appropriate for the type, intensity and timing of intended use.

RECEIVED

APR 03 2015







# **Additional Information**

RECEIVED

APR 03 2015

# Less Than 3-acre Conversion Exemption NOTICE OF TIMBER OPERATIONS

Date of Posting of this Notice: March 28, 2015

A Conversion exemption that may be of interest to you will be submitted to the California Department of Forestry & Fire Protection. The California Department of Forestry & Fire Protection will be reviewing the proposed timber operation for compliance with various laws and rules. The following briefly describes the proposed conversion exemption and where and how to get more information. Questions about the proposed conversion exemption or laws and rules governing timber operations should be directed to:

California Department of Forestry and Fire Protection Forest Practice Program 135 Ridgeway Avenue Santa Rosa, CA 95402 (707) 576-2959

# Information about the Conversion Exemption is as follows:

1. TIMBER OWNER OF RECORD: Dejan Petrushevski

Address: P.O. Box 2114

City: Redway

State: CA

Zip: 95560

Phone:

707-223-1601

2. TIMBERLAND OWNER OF RECORD: Dejan Petrushevski

Address: P.O. Box 2114 .

City: Redway

State: CA

Zlp: <u>95560</u>

Phone: 707-223-1601

3. LICENSED TIMBER OPERATOR(S): Joe Rice

Lic. No. A-641

Address: P.O. Box 374

City Loleta

State CA

Zip 95551

Phone <u>707-499-7150</u>

4. REGISTERED PROFESSIONAL FORESTER PREPARING NOTICE: Name Chris Carroll RPF Number 2628

Address Timberland Resource Consultants, 165 South Fortuna Blvd, Suite 4

City Fortuna State CA

Zip <u>95540</u>

Phone (707) 725-1897

- 5. AGENCY OF HUMBOLDT COUNTY RESPONSIBLE FOR LAND USE CHANGES: Humboldt County Planning Department
- PROJECT LOCATION: Located approximately 1.5 miles south of Briceland in the S 1/2 of NW 1/4 of Section 30, Township 4 South, Range 3 East, Humboldt County, HB&M, APN 222-083-07. Access to the conversion exemption area is from Somerville Road, which begins in Briceland from Old Briceland Road.
- TYPE OF CONVERSION: This is a conversion from timberland to agriculture and new road and the maximum size of this
  conversion exemption is less than three acres.

RECEIVED

APR 0 3 2015



April 3, 2015

TRITCHELL ERIC 1772 PINER RD #165 SANTA ROSA CA 95403

As the Registered Professional Forester preparing a Conversion Exemption per 14CCR 1104.1 for Dejan Petrushevski, I am required by the California Forest Practice Rules to notify all adjacent landowners of this proposed operation with the following information:

TIMBER OWNER OF RECORD: Dejan Petrushevski

Address P.O. Box 2114

City Redway

State CA

Zip 95560

Phone 707-223-1601

TIMBERLAND OWNER OF RECORD: Dejan Petrushevski

Address P.O. Box 2114

City Redway

State CA

Zip 95560

Phone 707-223-1601

LICENSED TIMBER OPERATOR:

Joe Rice

Lic. No. A-641

Address: P.O. Box 374

State: CA

<u>95551</u>

Phone: 707-499-7150

REGISTERED PROFESSIONAL FORESTER PREPARING NOTICE: Chris Carroll

Number 2628

Address Timberland Resource Consultants, 165 South Fortuna Blvd, Suite 4

City Fortuna

City: Loleta

State CA

Zip 95540

Phone (707) 725-1897

- AGENCY OF HUMBOLDT COUNTY RESPONSIBLE FOR LAND USE CHANGES: Humboldt County Planning Department
- PROJECT LOCATION: Located approximately 1.5 miles south of Briceland in the \$ 1/2 of NW 1/4 of Section 30, Township 4 South, Range 3 East, Humboldt County, HB&M. APN 222-083-07. Access to the conversion exemption area is from Somerville Road, which begins in Briceland from Old Briceland Road.
- 7. TYPE OF CONVERSION: This is a conversion from timberland to agriculture and new road and the maximum size of this conversion exemption is less than three acres.

Sincerely,



RECEIVED

APR 03 2015

COAST AREA OFFICE RESOURCE MANAGEMENT Chris Carroll, RPF #2628 Timberland Resource Consultants



April 3, 2015

Native American Heritage Commission 1550 Harbor Blvd., Room 100 West Sacramento, CA 95691

Dear Native American Heritage Commission:

As the Registered Professional Forester preparing a Conversion Exemption per 14CCR 1104.1 for Dejan Petrushevski, I am required by the California Forest Practice Rules to notify all Native Americans of this proposed operation with the following information:

1. TIMBER OWNER OF RECORD: Dejan Petrushevski

Address: P.O. Box 2114

City: Redway

State: CA

lp: <u>95560</u>

one: 707-2

707-223-1601

TIMBERLAND OWNER OF RECORD: <u>Dejan Petrushevski</u>

Address: P.O. Box 2114

City: Redway

State: CA

Zlp: <u>95560</u>

-

707-223-1601

3. LICENSED TIMBER OPERATOR: Joe Rice

Lic. No. A-641

Address: P.O. Box 374

City: Loleta

State: CA

Zip: 95551

Phone: 707-499-7150

4. REGISTERED PROFESSIONAL FORESTER PREPARING NOTICE: Name Chris Carroll RPF Number 2628

Address Timberland Resource Consultants, 165 South Fortuna Blvd, Suite 4

City Fortuna State CA

Zlp 95540

Phone (707) 725-1897

- 5. AGENCY OF HUMBOLDT COUNTY RESPONSIBLE FOR LAND USE CHANGES: Humboldt County Planning Department
- PROJECT LOCATION: <u>Located approximately 1.5 miles south of Briceland In the S 1/2 of NW ½ of Section 30, Township 4 South, Range 3 East, Humboldt County, HB&M, APN 222-083-07. Access to the conversion exemption area is from Somerville Road, which begins in Briceland from Old Briceland Road.
  </u>
- 7. TYPE OF CONVERSION: This is a conversion from timberland to agriculture and new road and the maximum size of this conversion exemption is less than three acres.

Sincerely,



RECEIVED

APR 03 2015

Chris Carroll, RPF #2628 Timberland Resource Consultants



April 3, 2015

Bear River Band of Rohnerville Rancheria 266 Kiesner Road Loleta, CA 95551

Dear Erica Cooper, Tribal Historic Preservation Officer:

As the Registered Professional Forester preparing a Conversion Exemption per 14CCR 1104.1 for Dejan Petrushevski, I am required by the California Forest Practice Rules to notify all Native Americans of this proposed operation with the following information:

1. TIMBER OWNER OF RECORD: Dejan Petrushevski

Address P.O. Box 2114

City Redway

State CA

Zip <u>95560</u>

Phone 707-223-1601

TIMBERLAND OWNER OF RECORD: <u>Dejan Petrushevski</u>

Address P.O. Box 2114

City Redway

State CA

Zip 95560

Phone 707-223-1601

3. LICENSED TIMBER OPERATOR:

Name: Joe Rice

Llc. No A-641

Address: P.O. Box 374

City: Loleta

State: CA

Zip: 95551

Phone: 707-499-7150

REGISTERED PROFESSIONAL FORESTER PREPARING NOTICE: Name Chris Carroll RPF Number 2628

Address Timberland Resource Consultants, 165 South Fortuna Blvd, Suite 4

City Fortuna

State CA

Zip <u>95540</u>

Phone (707) 725-1897

- 5. AGENCY OF HUMBOLDT COUNTY RESPONSIBLE FOR LAND USE CHANGES: Humboldt County Planning Department
- PROJECT LOCATION: Located approximately 1.5 miles south of Briceland in the S 1/2 of NW ½ of Section 30, Township 4 South, Range 3 East, Humboldt County, HB&M. APN 222-083-07. Access to the conversion exemption area is from Somerville Road, which begins in Briceland from Old Briceland Road.
- 7. TYPE OF CONVERSION: This is a conversion from timberland to agriculture and new road and the maximum size of this conversion exemption is less than three acres.

Sincerely,



Chris Carroll, RPF #2628 Timberland Resource Consultants

RECEIVED

APR 0 3 2015



April 3, 2015

InterTribal Sinkyone Wilderness Council P. O. Box 1523 Ukiah, CA 95482

Dear Hawk Rosales, Executive Director:

As the Registered Professional Forester preparing a Conversion Exemption per 14CCR 1104.1 for Dejan Petrushevski, I am required by the California Forest Practice Rules to notify all Native Americans of this proposed operation with the following information:

TIMBER OWNER OF RECORD Dejan Petrushevski

Address P.O. Box 2114

City Redway

State CA

Zlp 95560

Phone 707-223-1601

TIMBERLAND OWNER OF RECORD: Dejan Petrushevski

Address P.O. Box 2114

City Redway

State CA

Zip 95560

Phone 707-223-1601

LICENSED TIMBER OPERATOR:

Name: Joe Rice

Lic. No A-641

Address: P.O. Box 374

City: Loleta

State: CA

Zip: 95551

Phone: 707-499-7150

REGISTERED PROFESSIONAL FORESTER PREPARING NOTICE: Name Chris Carroll RPF Number 2628

Address Timberland Resource Consultants, 165 South Fortuna Blvd, Suite 4

City Fortuna State CA

Zlp <u>95540</u>

Phone (707) 725-1897

- AGENCY OF HUMBOLDT COUNTY RESPONSIBLE FOR LAND USE CHANGES; Humboldt County Planning Department
- 6. PROJECT LOCATION: Located approximately 1.5 miles south of Briceland in the S 1/2 of NW 1/4 of Section 30, Township 4 South, Range 3 East, Humboldt County, HB&M. APN 222-083-07. Access to the conversion exemption area is from Somerville Road, which begins in Briceland from Old Briceland Road.
- 7. TYPE OF CONVERSION: This is a conversion from timberland to agriculture and new road and the maximum size of this conversion exemption is less than three acres.

Sincerely,



Chris Carroll, RPF #2628 Timberland Resource Consultants

RECEIVED

APR 03 2015



April 3, 2015

Round Valley Indian Tribes of the Round Valley Reservation 77826 Covelo Road Covelo, CA 95428

Dear Stephanie Britton, Natural Resources:

As the Registered Professional Forester preparing a Conversion Exemption per 14CCR 1104.1 for Dejan Petrushevski, I am required by the California Forest Practice Rules to notify all Native Americans of this proposed operation with the following information:

TIMBER OWNER OF RECORD: Dejan Petrushevski

Address P.O. Box 2114

City Redway

State CA

Zip 95560

Phone 707-223-1601

TIMBERLAND OWNER OF RECORD: Dejan Petrushevski

Address P.O. Box 2114

City Redway

State CA

Zip 95560

Phone 707-223-1601

LICENSED TIMBER OPERATOR:

Name: Joe Rice

Llc. No A-641

Address: P.O. Box 374

City: Loleta

State CA:

Zlp: 95551

Phone: 707-499-7150

REGISTERED PROFESSIONAL FORESTER PREPARING NOTICE: Name Chris Carroll RPF Number 2628

Address Timberland Resource Consultants, 165 South Fortuna Blvd, Suite 4

City Fortuna State CA

Zip 95540

Phone (707) 725-1897

- AGENCY OF HUMBOLDT COUNTY RESPONSIBLE FOR LAND USE CHANGES: Humboldt County Planning Department
- PROJECT LOCATION: Located approximately 1.5 miles south of Briceland in the S 1/2 of NW 1/2 of Section 30, Township 4 South, Range 3 East, Humboldt County, HB&M. APN 222-083-07. Access to the conversion exemption area is from Somerville Road, which begins in Briceland from Old Briceland Road.
- 7. TYPE OF CONVERSION: This is a conversion from timberland to agriculture and new road and the maximum size of this conversion exemption is less than three acres.

Sincerely,



Chris Carroll, RPF #2628 Timberland Resource Consultants RECEIVED

APR 03 2015



April 3, 2015

Wailaki Tribe P.O. Box 1284 Redway CA 95560

Dear Louis Hoaglin Sr., Chairperson:

As the Registered Professional Forester preparing a Conversion Exemption per 14CCR 1104.1 for Dejan Petrushevski, I am required by the California Forest Practice Rules to notify all Native Americans of this proposed operation with the following information:

1. TIMBER OWNER OF RECORD: Dejan Petrushevski

Address P.O. Box 2114

City Redway

State CA

Zip 95560

Phone 707-223-1601

2. TIMBERLAND OWNER OF RECORD: Dejan Petrushevski

Address P.O. Box 2114

City Redway

State CA

Zip 95560

Phone 707-223-1601

3. LICENSED TIMBER OPERATOR: Name: Joe Rice

Lic. No A-641

Address: P.O. Box 374

City: Loleta

State: CA

Zlp: 95551

Phone: 707-499-7150

4. REGISTERED PROFESSIONAL FORESTER PREPARING NOTICE: Name <u>Chris Carroll</u> RPF Number <u>2628</u>

Address Timberland Resource Consultants, 165 South Fortuna Blvd, Suite 4

City Fortuna State CA

Zip 95540

Phone (707) 725-1897

- 5. AGENCY OF HUMBOLDT COUNTY RESPONSIBLE FOR LAND USE CHANGES: Humboldt County Planning Department
- 6. PROJECT LOCATION: Located approximately 1.5 miles south of Briceland in the S 1/2 of NW ½ of Section 30, Township 4 South, Range 3 East, Humboldt County, HB&M. APN 222-083-07. Access to the conversion exemption area is from Somerville Road, which begins in Briceland from Old Briceland Road.
- 7. TYPE OF CONVERSION: This is a conversion from timberland to agriculture and new road and the maximum size of this conversion exemption is less than three acres.

Sincerely,



Chris Carroll, RPF #2628 Timberland Resource Consultants

RECEIVED

APR 03 2015



April 3, 2015

Wivot Tribe 1000 Wiyot Drive Loleta, CA 95551

Dear Thomas Torma, Cultural Director/Tribal Historic Preservation Officer:

As the Registered Professional Forester preparing a Conversion Exemption.per 14CCR 1104.1 for Dejan Petrushevski, I am required by the California Forest Practice Rules to notify all Native Americans of this proposed operation with the following information:

TIMBER OWNER OF RECORD: Dejan Petrushevski

Address P.O. Box 2114

City Redway

State CA

Zip 95560

Phone 707-223-1601

TIMBERLAND OWNER OF RECORD: Delan Petrushevski

Address P.O. Box 2114

City Redway

State CA

Zip 95560

Phone 707-223-1601

LICENSED TIMBER OPERATOR: Name: Joe Rice

Llc. No A-641

Address: P.O. Box 374

City: Loleta

State: CA

Zip: 95551

Phone: 707-499-7150

REGISTERED PROFESSIONAL FORESTER PREPARING NOTICE: Name Chris Carroll RPF Number 2628

Address Timberland Resource Consultants, 165 South Fortuna Blvd, Suite 4

City Fortuna State CA

Zip 95540

Phone (707) 725-1897

- AGENCY OF HUMBOLDT COUNTY RESPONSIBLE FOR LAND USE CHANGES: Humboldt County Planning Department 5.
- PROJECT LOCATION: Located approximately 1.5 miles south of Briceland in the S 1/2 of NW 1/4 of Section 30, Township 4 South, Range 3 East, Humboldt County, HB&M. APN 222-083-07. Access to the conversion exemption area is from Somerville Road, which begins in Briceland from Old Briceland Road.
- TYPE OF CONVERSION: This is a conversion from timberland to agriculture and new road and the maximum size of this conversion exemption is less than three acres.

Sincerely,



Chris Carroll, RPF #2628 Timberland Resource Consultants RECEIVED

APR 03 2015