

PROPOSED KNAPEK BRENT **ZONE RECLASIFICATION Coastal Zone Boundary HONEYDEW AREA** 

Project Area = PLN-2022-17796

APN: 107-091-007; 107-096-002

Feet

This map is intended for display purposes and should not be used for precise measurement or

for accuracy.

navigation. Data has not been completely checked

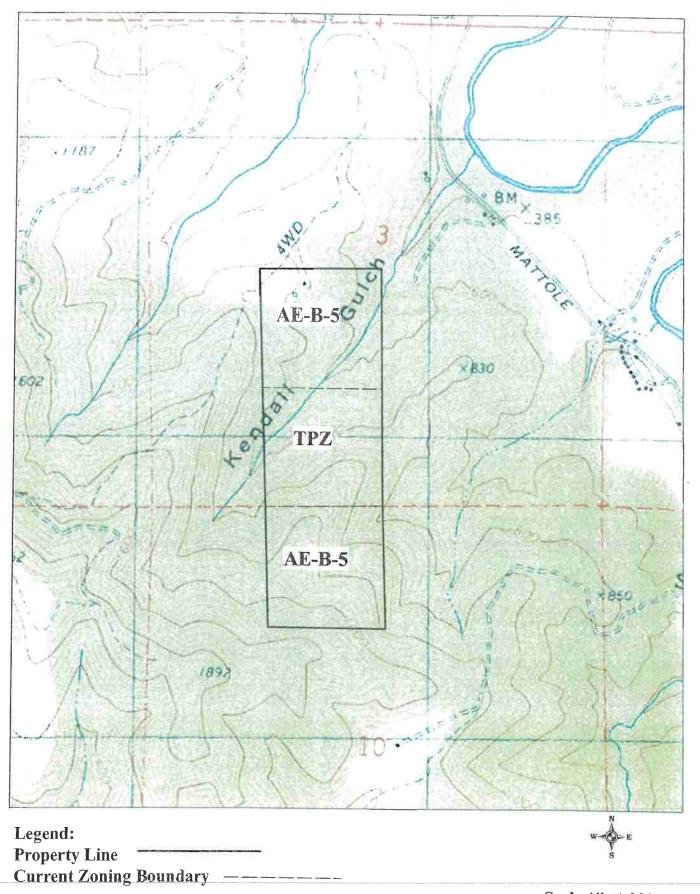




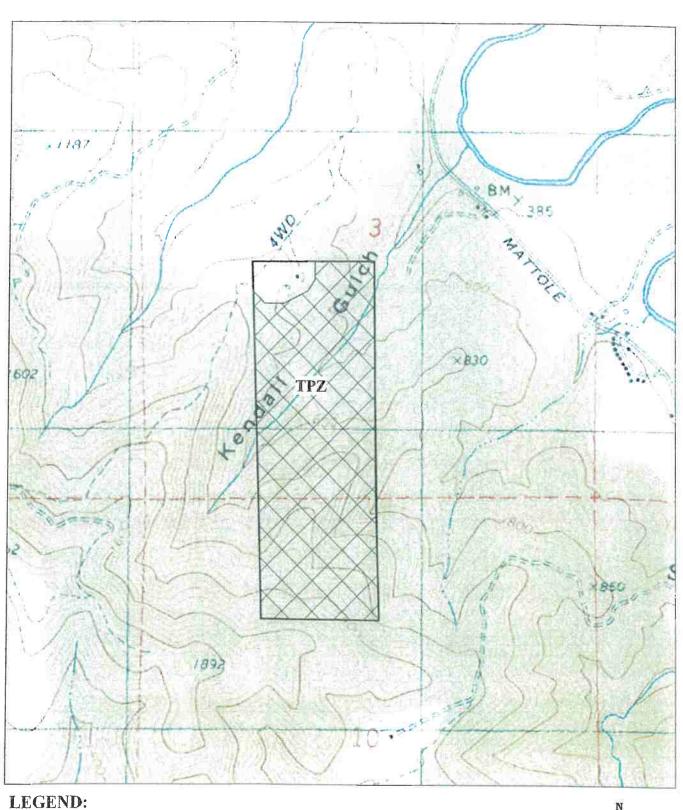
### **Rezone Map**



# Knapek Honeydew Property TPZ Rezone Current Zoning Portions of Sections 3 & 10, T3S, R1W, H. B. & M.

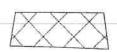


#### Knapek Honeydew Property TPZ Rezone Proposal Portions of Sections 3 & 10, T3S, R1W, H. B. & M.

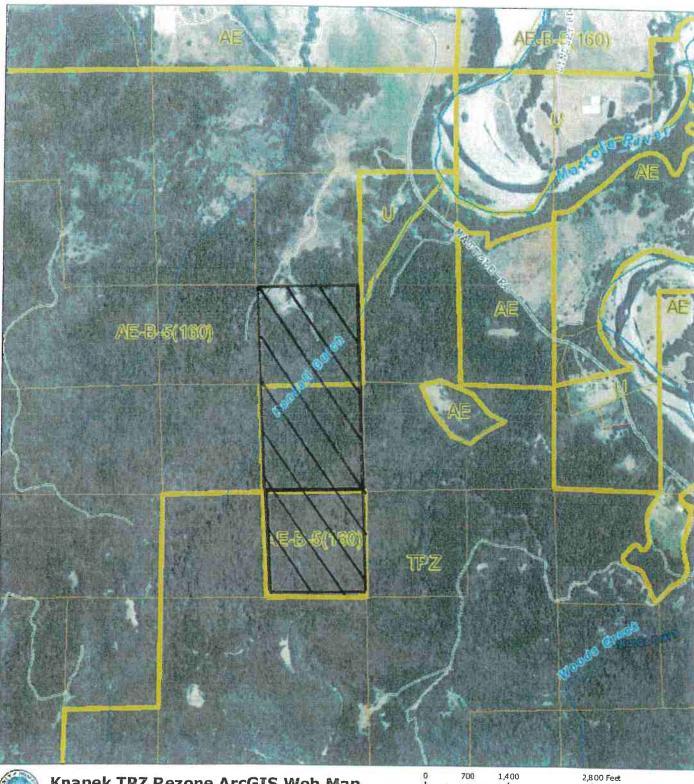


**Property Boundary** 

**Proposed Zoning** 



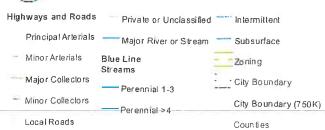
Scale 1"=1,000'





#### **Knapek TPZ Rezone ArcGIS Web Map**

Humboldt County Planning and Building Department



2,800 Feet 0.5 Miles 0.125 0.25 RF= 1:18,056 1 in = 1,505 ft

Printed: September 21, 2021

Web AppBuilder 2.0 for ArcGIS

Map Disclaimer:

while every effort has been made to assure the accuracy of this information, it should be understood that it does not have the force & effect of law, rule, or regulation. Should any difference or error occur, the law will take precedence.

Source: Source: Esri, Maxar, GeoEye, Earthstar Geographics, CNES/Airbus DS, USDA, USGS, AeroGRID, IGN, and the GIS User Community, Humboldt County GIS, Esri, HERE, Garmin, (c) OpenStreetMap contributors, and the GIS user community

## Knapek Honeydew Property TPZ Rezone Proposal Portions of Sections 3 & 10, T3S, R1W, H.B. &M

