

Date: 2-4-22

COUNTY OF HUMBOLDT PLANNING AND BUILDING DEPARTMENT CURRENT PLANNING DIVISION

3015 H Street Eureka CA 95501 Fax: (707) 268-3792 Phone: (707) 445-7541 http://www.co.humboldt.ca.us/planning/

6	FIVED
FE	B - 3 2022 nboldt County
Hur	PLANNING

To:	CALFIRE Attn: Chris Ramey, 118 S. Fortuna Blvd., Fortuna CA 95540
From:	TREVOR ESTLOW
Subject	: Exception Request from Humboldt County Fire Safe Regulation
	Section(s): 1273.08 (dead.end road length) and 1273.01 (width)
	APN: 403-081-23
	Property Owners Name: John & Letha Blair
	Situs Address: 3706 Pigeon Point Rd Eureka, CA 95503
	Building Permit Application Number: (if applicable)
	арана (1997) Ф

Enclosed please find a request for an exception to the State Fire Safe Regulations. Please review this request and contact _______ of this office with your agency's decision.

ATTACHMENTS:

- [X] Exception Request Form
- [X] Plot Plan
- [] Other: _____

	Staff Use	Only				
Receipt # PLR22_0268125.00 fee)	Date Accepted: 2/3/22		TE	Date Ma	iled to CDF:	2/4/22
Zoning: $AG-B-5(5)$	Standard Setbacks:	30	_Front;	30	Rear; <u></u>	OSide
Date Parcel Created: 1999	Approximat	e Size of	Parcel in	Acres:	20	

Packet MUST contain all 3 pages to be considered complete

PLN-2022-17614

PROPERTY OWNER: John + Letha Blair

EXCEPTION REQUEST FORM

APN: 403. 081 . 23 .

SRA Fire Safe Regulations

Exceptions to standards within the SRA Fire Safe Regulations, 2020 will be allowed by the California Department of Forestry and Fire Protection (CALFIRE) where it can be shown that the exception provides the same overall practical effect as these regulations towards providing defensible space ¹ (14 CCR, Division 1.5, Chapter 7 Fire Protection, Subchapter 2, Articles 1-5. SRA Fire Safe Regulations, 2020, Section 1270.06).

1. This request is for an exception from Section(s) of the SRA Fire Safe Regulations which requires (briefly describe standard or practice (e.g. 30 foot building setback))

	Hachen	
	Sel atte	
-		

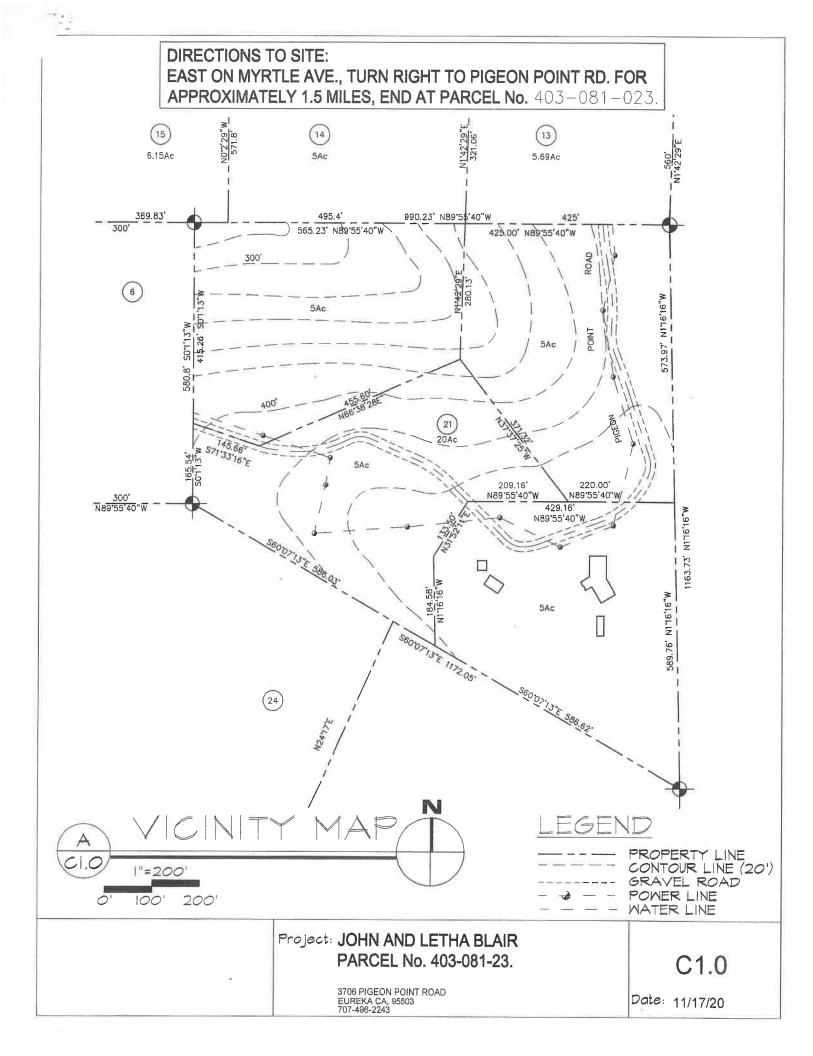
2. This request will provide the same overall practical effect as the Fire Safe Regulations towards defensible space because (specify the material facts that support the granting of the exception)

(Attach additional sheet(s) if necessary)

3. The following specific mitigation measures are proposed as part of this exception request (list any measure(s) to be used to meet the intent of the fire safe standard or practice (e.g. fuel modification and vegetation maintenance easement over adjacent property to achieve equivalent of a 30 foot building setback)

4. Attached is a plot plan showing the proposed location and sitting of the exception and / or mitigation measures described above.

¹ Defensible space: The area within the perimeter of a parcel, development, neighborhood or community where basic wildland fire protection practices and measures are implemented, providing the key point of defense from an approaching wildfire or defense against encroaching wildfires or escaping structure fires. The perimeter as used in this regulation is the area encompassing the parcel or parcels proposed for construction and/or development, excluding the physical structure itself. The area is characterized by the establishment and maintenance of emergency vehicle access, emergency water reserves, street road names and building identification, and fuel modification measures.



Property Owner: John and Letha Blair

CALFIRE Exception Request

We are seeking authorization to subdivide a property (within a State Responsibility Area for Fire Protection) served by a road exceeding the dead-end road length restrictions found in section 1273.08 of the State Fire Safe Regulations.

Section 1273.01 (Road Width)

This request will attempt to provide the same overall practical effect as the Fire Safe Regulations towards defensible space because there will be room for emergency vehicles to pass evacuating vehicles for the majority of the road, up to the border of the proposed subdivision. Pigeon Point Rd is a two-lane road (w/middle stripe) up to 1.1 miles from Myrtle Ave. The next .4 mile to the border line is over 20' wide, except at the 3399 and 3522 residences (3522 has now been mitigated). There are several intervisible turnouts along this .4 mile, as well as throughout the driveways of the proposed parcels.

The following specific mitigation measures are proposed as part of this exception request:

1. At 3399, the road width is 18 feet, due to brush, which will be cut back to provide the required road width.

2.At 3522, the mailbox has been moved back to provide the required width.

3. A turnout, 40' wide and 80' long has been created for the road just below the gate (markers 8-9).

4. From the termination of the county maintained road, there are segments of road that are paved but have rilling and erosion affecting the width of drivable surface, occurring on the outboard edge of the road prism. In paved areas, the pavement does not evenly cover the roadway and bare mineral soil is exposed. During some parts of the year, these areas of bare dirt would become muddy and slippery. Appropriate mitigation will be to add an all-weather surface treatment for approximately 2300' from near the address of 3220 Pigeon Point Road (Marker 1) to the parcel proposed for subdivision. Roads within the proposed parcel subdivision will also be treated in this manner.

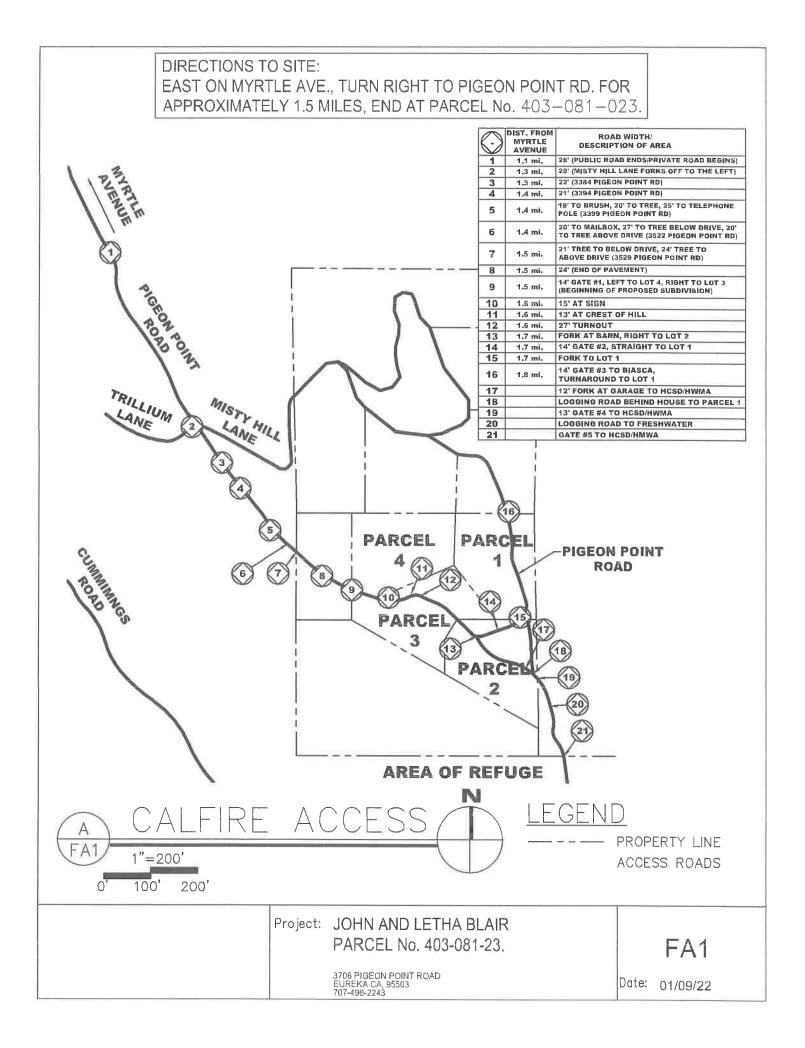
6. A Road Association for the created parcels will be formed to ensure that roads within the subdivision are maintained and access is ensured.

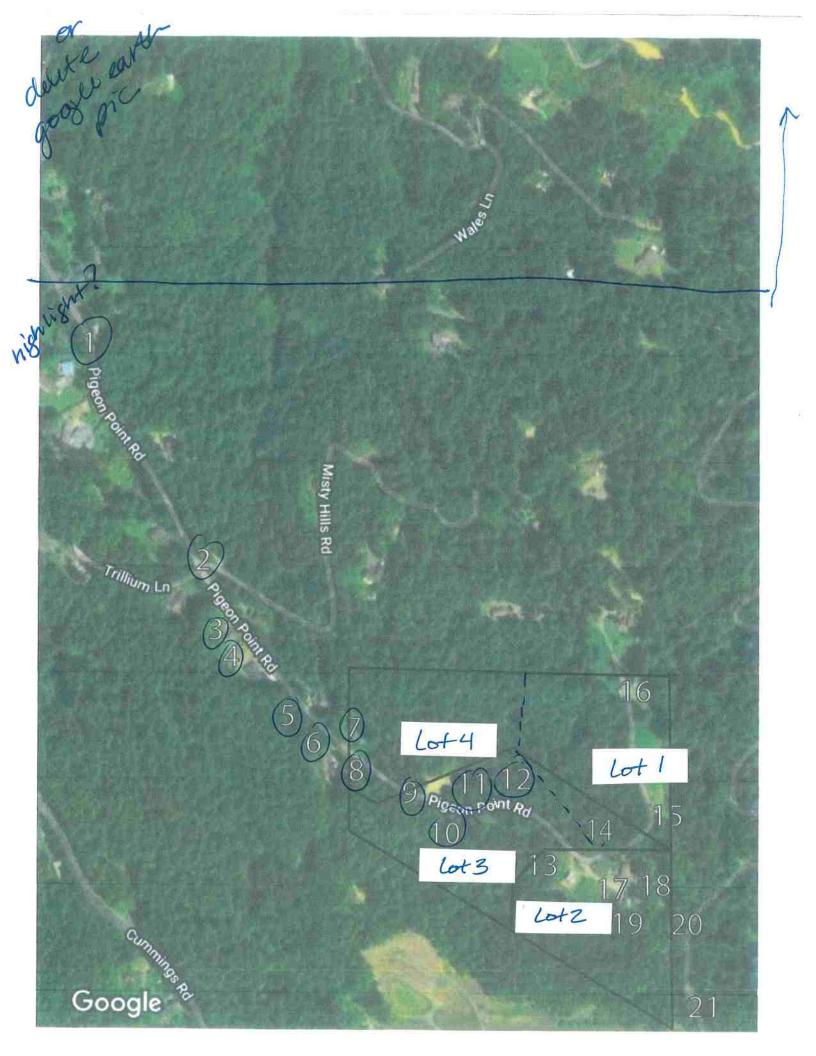
Section 1273.08 (Road Length)

This request will attempt to provide a similar overall practical effect as the Fire Safe Regulations towards defensible space because Pigeon Point has historically been a long, dead-end road. Wildland fire protection practices and measures are in place on all proposed parcels, including open pasture areas and buildings/building sites with fire-safe clearance to the surrounding coastal redwood (fire resistant) forest. The existing residence has a metal roof and fire resistant siding, and the address is clearly marked. The HCSD water tank that supplies the area is on adjacent HMWA property. The following specific mitigation measures are proposed as part of this exception request:

1. The HWMA landfill could be utilized as a wildfire refuge area. There is access to this site from the southeast corner of the proposed subdivision. There are two locked gates that exist that would create barriers to residents attempting to evacuate. Durable permissions and combination locks(or other shareable option) will be obtained, so that in the event of future change in property ownership, new owners will have access to the site.

2.Fuel modification and vegetation maintenance practices will be continued, and any new construction will use fire resistant building materials. Fire hydrant(s) will be installed per subdivision requirements. Any future homesite addresses will be clearly displayed. p2of2






Proposed Minor Subdivision John and Letha Blair 3706 Pigeon Point Road Eureka, CA 95503 AP #403-081-023



CALFIRE Exception Request

Proposed Minor Subdivision John and Letha Blair 3706 Pigeon Point Road Eureka, CA 95503 AP #403-081-023



Marker 1

CALFIRE Exception Request

Proposed Minor Subdivision John and Letha Blair 3706 Pigeon Point Road Eureka, CA 95503 AP #403-081-023



Marker 2


CALFIRE Exception Request Proposed Minor Subdivision John and Letha Blair 3706 Pigeon Point Road















CALFIRE Exception Request

Proposed Minor Subdivision John and Letha Blair 3706 Pigeon Point Road Eureka, CA 95503 AP #403-081-023



Marker 10



Marker 11







Marker 14

CALFIRE Exception Request

Proposed Minor Subdivision John and Letha Blair 3706 Pigeon Point Road Eureka, CA 95503 AP #403-081-023





Marker 16



Marker 17



Marker 18



Marker 19



Marker 20





DEPARTMENT OF FORESTRY AND FIRE PROTECTION

118 S. Fortuna Blvd Fortuna, CA 95540 (707) 725-4413 Website: <u>www.fire.ca.gov</u>



Ref: 7100 Planning Date: November 1, 2022

To: Humboldt County Planning and Building Department 3015 H Street Eureka, CA 95501

RE: Project/Owner: John and Letha Blair APN: 403-081-023 Area: Eureka

CAL FIRE has reviewed this exception request for the following Fire Safe Regulations:

See revised CAL FIRE Exception Request for proposed minor subdivision.

Field inspection revealed that site conditions are as described within the exception request form. CAL FIRE can support the approval of this exception request.

Chris Ramey Battalion Chief, Fire Planning CALFIRE Humboldt – Del Norte Unit

For Kurt McCray, Unit Chief