DocuSign Envelope ID: A7A66D26-EAB9-47F8-9CD0-9E0627C3E4A7 HUIVIBULDI CUUNIY DEPARTMENT OF PUBLIC WORKS ROAD EVALUATION REPORT

PART A: Part A may be completed by the applicant					
Applicant Nam	e: PANTHER ROCK GROWERS	APN:	Canada - 11496- 210-162-007 Dogwood - 11497 - 210-162-008		
Planning & B	uilding Department Case/File No.:	Maui - 11498- 210-144-015 '84 - 11499 - 210-144-014			
Road Name:	Burr Valley Road	_ (comple	ete a separate form for each road)		
From Road (C	Cross street): Highway 36				
To Road (Cro	ss street): Private Road				
Length of road	d segment: 9.6	miles	Date Inspected: 5/7/2019		
Road is maintained by: County Other private					
(State, Forest Service, National Park, State Park, BLM, Private, Tribal, etc) Check one of the following:					
Box 1	The entire road segment is developed to Categorichecked, then the road is adequate for the propo	•	,		
Box 2 🗸	The entire road segment is developed to the equivalent of a road category 4 standard. If checked, then the road is adequate for the proposed use without further review by the applicant.				
	An equivalent road category 4 standard is defined as a roadway that is generally 20 feet in width, but has pinch points which narrow the road. Pinch points include, but are not limited to, one-lane bridges, trees, large rock outcroppings, culverts, etc. Pinch points must provide visibility where a driver can see oncoming vehicles through the pinch point which allows the oncoming vehicle to stop and wait in a 20 foot wide section of the road for the other vehicle to pass.				
Box 3	The entire road segment is not developed to the equivalent of road category 4 or better. The road may or may not be able to accommodate the proposed use and further evaluation is necessary. Part B is to be completed by a Civil Engineer licensed by the State of California.				
The statements in PART A are true and correct and have been made by me after personally inspecting and measuring the road. A map showing the location and limits of the road being evaluated in PART A is attached.					
	—DocuSigned by:		5/9/2019		
Signature	full the		Date		
Name Printed	——58D81B57A7364AF Curtis Tatum				

Important: Read the instructions before using this form. If you have questions, please call the Dept. of Public Works Land Use Division at 707.445.7205.

DocuSign Envelope ID: A7A66D26-EAB9-47F8-9CD0-9E0627C3E4A7 HUIVIBULDI CUUNIX DEPARTMENT OF PUBLIC WORKS ROAD EVALUATION REPORT

PART A: P	art A may be completed by the applicant				
Applicant Nar	ne: PANTHER ROCK GROWERS	APN:	Canada - 11496- 210-162-007 Dogwood - 11497 - 210-162-008		
Planning & F	Building Department Case/File No.:		Maui - 11498- 210-144-015 '84 - 11499 - 210-144-014		
Road Name:	Segment "A" - Private Road	(compl	ete a separate form for each road)		
From Road (Cross street): Burr Valley				
To Road (Cro	oss street): subject parcel				
Length of roa	ad segment: 0.6	miles	Date Inspected: 5/7/2019		
Road is main	·	National Parl	k, State Park, BLM, Private, Tribal, etc)		
Box 1	The entire road segment is developed to Cate checked, then the road is adequate for the pre-	~ .	· · · · · · · · · · · · · · · · · · ·		
Box 2 🗸	The entire road segment is developed to the equivalent of a road category 4 standard. If checked then the road is adequate for the proposed use without further review by the applicant.				
	An equivalent road category 4 standard is down width, but has pinch points which narrow the one-lane bridges, trees, large rock outcropped visibility where a driver can see oncoming venticle to stop and wait in a 20 for pass.	e road. Pinc ings, culverts ehicles throu	th points include, but are not limited to, s, etc. Pinch points must provide agh the pinch point which allows the		
Box 3	The entire road segment is not developed to may or may not be able to accommodate the Part B is to be completed by a Civil Enginee	proposed us	e and further evaluation is necessary.		
	nts in PART A are true and correct and have be e road. A map showing the location and limits o	•			
	DocuSigned by:		5/9/2019		
Signature	58D81B57A7364AF		Date		
Name Printed					
	Curtis Tatum				

Important: Read the instructions before using this form. If you have questions, please call the Dept. of Public Works Land Use Division at 707.445.7205.

DocuSign Envelope ID: A7A66D26-EAB9-47F8-9CD0-9E0627C3E4A7 HUIVIBULDI CUUNIX DEPARTMENT OF PUBLIC WORKS ROAD EVALUATION REPORT

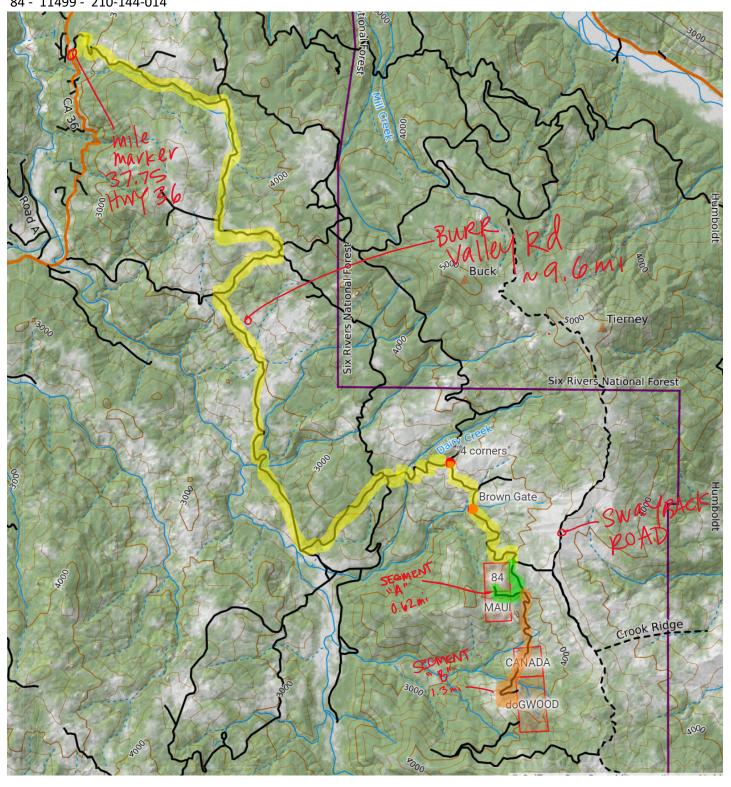
PART A: P	art A may be completed by the applicant		
Applicant Nar	ne: PANTHER ROCK GROWERS	APN	Canada - 11496- 210-162-007 : Dogwood - 11497 - 210-162-008
Planning & E	Building Department Case/File No.:		
Road Name:	Segment "B" - Private Road	(comp	lete a separate form for each road)
From Road (Cross street): Segment "A" - Private Road		
To Road (Cro	oss street): subject parcel		
Length of roa	ad segment: 1.3	miles	Date Inspected: 5/7/2019
Road is main	ntained by: County Other private		
Check one of	(State, Forest Service, I f the following:	National Par	k, State Park, BLM, Private, Tribal, etc.
Box 1	The entire road segment is developed to Cate checked, then the road is adequate for the pro-	0 0	,
Box 2 🗸	The entire road segment is developed to the then the road is adequate for the proposed us	-	<u> </u>
	An equivalent road category 4 standard is dewidth, but has pinch points which narrow the one-lane bridges, trees, large rock outcropped visibility where a driver can see oncoming venticle to stop and wait in a 20 for pass.	e road. Pind ings, culvert ehicles throi	ch points include, but are not limited to, ts, etc. Pinch points must provide ugh the pinch point which allows the
Box 3	The entire road segment is not developed to the equivalent of road category 4 or better. The roamay or may not be able to accommodate the proposed use and further evaluation is necessary. Part B is to be completed by a Civil Engineer licensed by the State of California.		
	nts in PART A are true and correct and have be e road. A map showing the location and limits of	-	
	DocuSigned by:		5/9/2019
Signature	1 and		Date
Name Printed	58D81B57A7364AF d		
	Curtis Tatum		

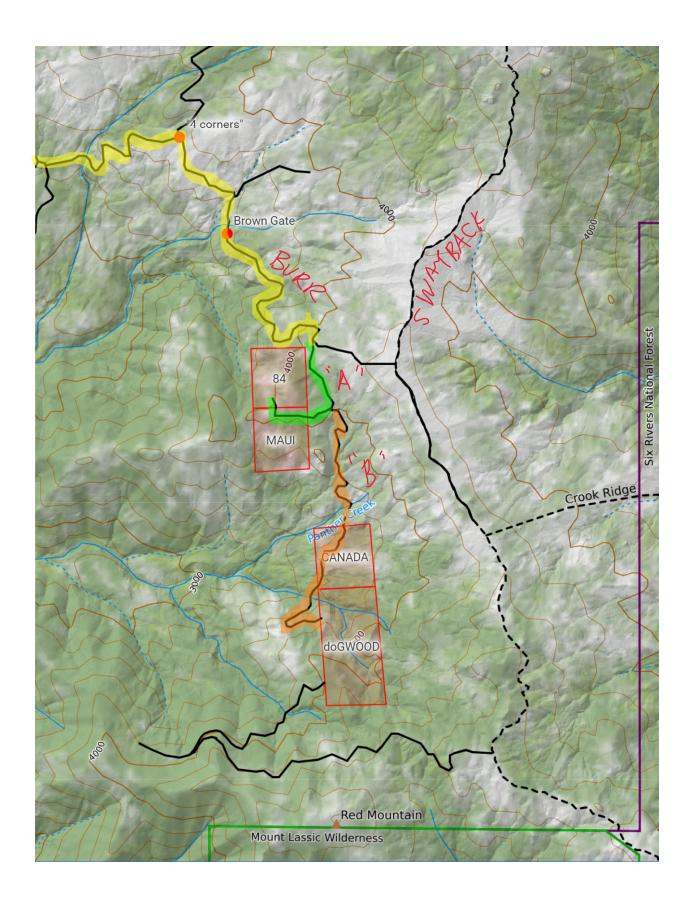
Important: Read the instructions before using this form. If you have questions, please call the Dept. of Public Works Land Use Division at 707.445.7205.

ROUTE MAP

NAME - APPS# - APN

Canada - 11496- 210-162-007 Dogwood - 11497 - 210-162-008 Maui - 11498- 210-144-015 '84 - 11499 - 210-144-014





Starting from HWY 36, heading SE on Burr Valley Road



Mile 0.0 from HWY 36



Mile 0.1 from HWY 36



Mile 0.3 from HWY 36



Mile 0.4 from HWY 36



Mile 0.5 from HWY 36



Mile 0.6 from HWY 36



0.7 miles from HWY 36



Mile 0.8 from HWY 36



Mile 1.2 from HWY 36



Mile 1.6 from HWY 36



Mile 1.7 from HWY 36



Mile 1.8 from HWY 36



2.0 miles from HWY 36



2.5 miles from HWY 36



3.0 miles from HWY 36



3.5 miles from HWY 36



4 miles from HWY 36



4.5 miles from HWY 36



5 miles from HWY 36



5.5 miles from HWY 36



6.3 miles from HWY 36



7 miles from HWY 36



7.7 miles from HWY 36




8.8 miles from HWY 36

4corners




Mile 9.1 from HWY 36 – 4 corners



9.2 Mi



Mile 9.3



Mile 9.4 - BROWN GATE



9.6 miles from HWY 36

Junction of Burr Valley Road and Private Road




0.1 mi along private road "Segment A"



0.3 mi along private road "Segment A"



0.4 mi along private road "Segment A" – MAUI parcel entrance



0.6 mi along private road "Segment A" – '84 parcel entrance



0.25 mi along private road "Segment B"



0.5 mi along private road "Segment B" – CANADA parcel entrance



0.7 mi along private road "Segment B" – on CANADA parcel



1 mi along private road "Segment B" – on neighboring parcel just past CANADA parcel exit



1.3 mi along private road "Segment B" - at DOGWOOD parcel entrance